Enrich and Enhance the Application of TEMPO and GEOS Data Products for Regional Air Quality and Public Health Management under Smoke Conditions

Jun Wang
College of Engineering
University of Iowa

NASA Health and Air Quality Applications Program Review 2022

22 September 2022

Team Members & Collaborators

Co-Investigators:

Xiong Liu Harvard Smithsonian Observatory

Melanie Follette-Cook NASA GSFC

Daven Henze University of Colorado-Boulder

Collaborators:

Scott Epstein South Coast Air Quality Management District, CA

Zac Adelman Lake Michigan Air Directors Consortium

Martha Webster Maine Department of Environmental Protection

Daniel Welsh Colorado Department of Public Health & Environment

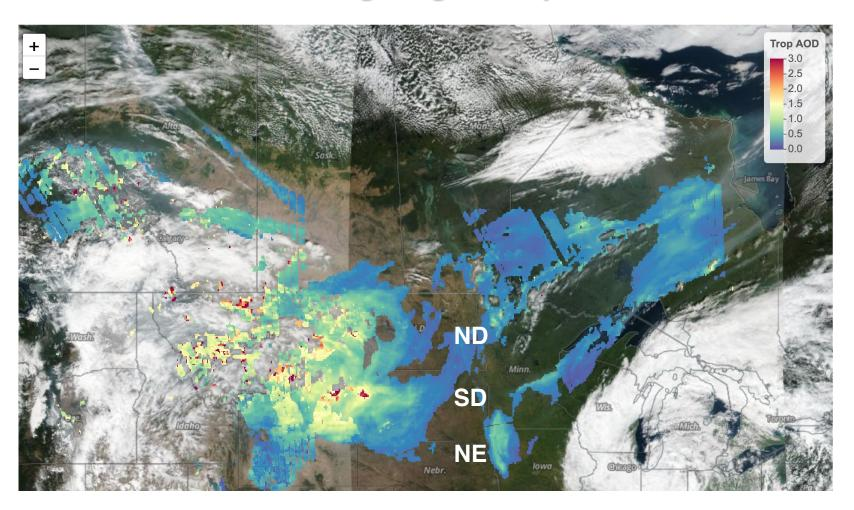
Daniel Ross Oklahoma Department of Environmental Quality

Christoph Keller Universities Space Research Association

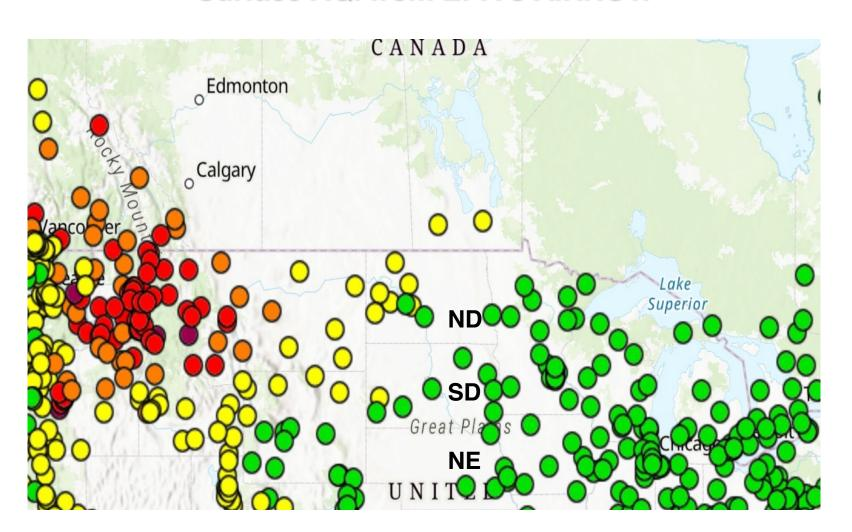
Decision-making Activities

- AQ forecast and public health management activities
- Exceptional event analysis
- A new website/decision support system, FireAQ integrates in NRT:
 - Aerosol optical centroid height (AOCH) and AOD from TEMPO
 - Fire combustion efficiency product from JPSS and S-NPP
 - GEOS-FP (forward processing) forecast of surface PM_{2.5}
 - GEOS-CF (composition forecast) of O₃

High AOD over the Great Plains associated with long-range transport of smoke



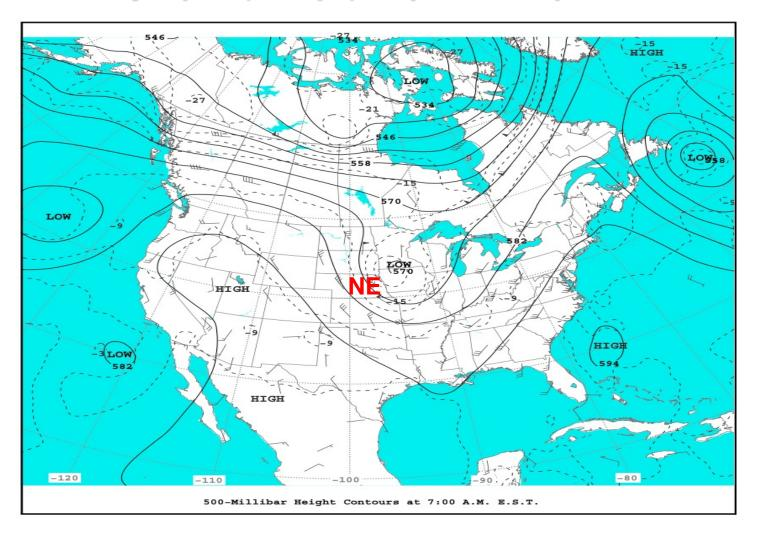
Surface AQI from EPA's AIRNOW



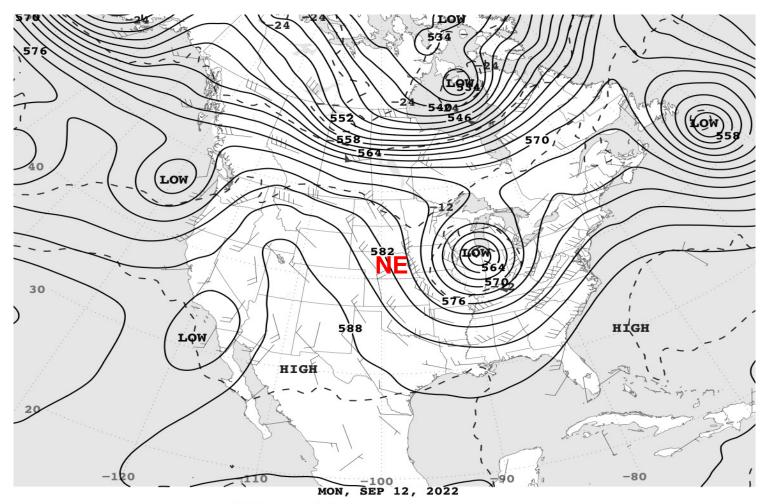
Hourly AOCH data from TEMPO using TROPOMI data as proxy

12 Sep. 2022 AOCH-O2AB (Km) ND Iso. SD NE

Synoptic (500hpa) map on 11 Sep. 2022



Synoptic (500hpa) map on 12 Sep. 2022



500-Millibar Height Contours at 7:00 A.M. E.S.T.

So far

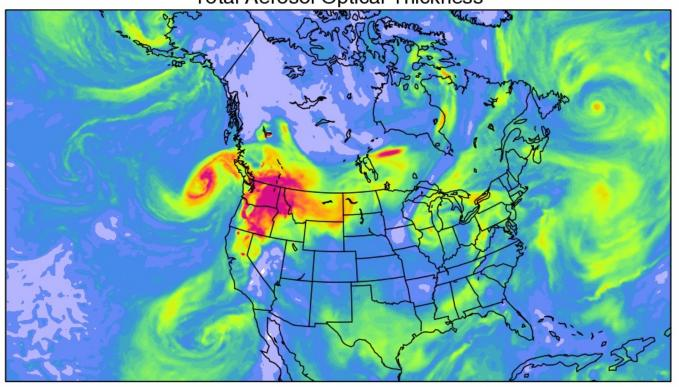
- Received the grant and made two subawards to two Co-Is' institution in August 2022
- A postdoc is hired to engage with stakeholders
- The AOCH product (from TROPOMI) has now been requested by and delivered to several groups (including modeling groups at NOAA)
- Is working with Melanie Follette-Cook to find another person to support engagement and the application of GEOS-FP/CF.
- ARL 2/3 → ARL8





NASA/GMAO - GEOS Forecast Initialized on 12z 09/12/2022

Total Aerosol Optical Thickness



006 hr forecast valid Mon 18z 2022-09-12

