Saharan Dust Early Warning System: Protecting public health in Puerto Rico

NASA Science Mission Directorate Earth Science Division Applied Sciences Program

Program Area (Health and Air Quality) PI: Dr. Pablo A. Mendez-Lazaro University of Puerto Rico Medical Sciences Campus Environmental Health Department pablo.mendez1@upr.edu

2022 NASA Annual Meeting September 2022

(No-cost extension)

NASA Grant Number 80NSSC19K0194





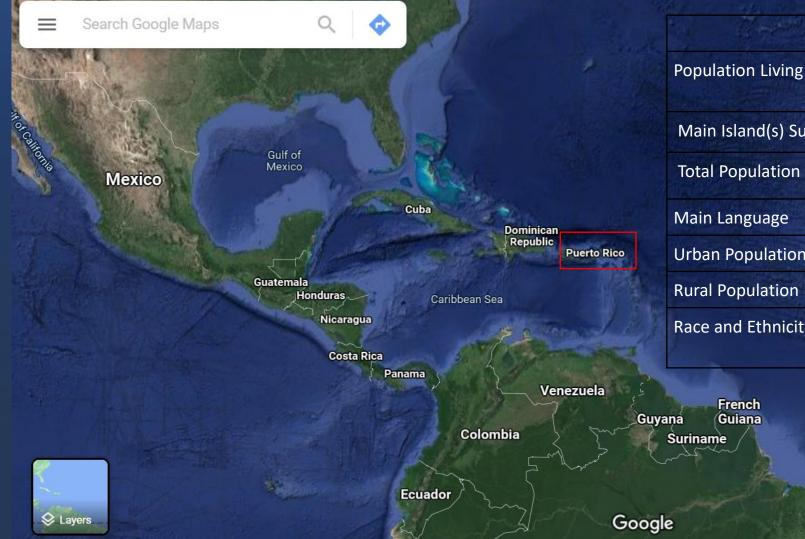


# Saharan Dust Early Warning System: Protecting public health in Puerto Rico

- On Nov 2017, we proposed to characterize the distribution pattern and variability of *Saharan Dust* using Earth observations data from satellites and ground stations, and quantify the impact on respiratory diseases in Puerto Rico.
- This research is co-designing a **Public Health Early Warning** (Monitoring) System that integrates data from Earth observing satellites, in situ, and modeled weather information, and public health data.
  - Working Group 1: Resilience, Public Health and Well Being.
  - Working Group 2: Atmospheric Forcing and Air Quality.
  - Working Group 3: Decision Support Tool: Computation and Visualization.



HCD Approach



Puerto Rico	Sign in		
43.5% (US 11.4%)	C		
3,423.80 (sq. m	80 (sq. mi)		
3,263,584	Western Sahara		
Spanish	Mauritanit		
93%	The -		
	enegal		
The Gambia 98.7% Hispanic Guihea Besau			
(US 18.5% Hispanic or			
	Sierra Leone		
	Liberia		
	¢		
	+		
	- 1		
• · · · · · · · · · · · · · · · · · · ·	📲 × 🎽		
	43.5% (US 11.4%) 3,423.80 (sq. m 3,263,584 Spanish 93% 7% s 98.7% Hispanic Citie		

Core Team members: Epidemiology, Environmental Health, Remote Sensing, Chemistry, Atmospheric Science, Climatology





Olga L. Mayol-Bracero, Ph.D.





PI: Pablo A. Méndez-Lázaro, Ph.D.

Daniel Otis, PhD



Frank Muller-Karger, Ph.D



Cynthia M. Pérez-Cardona, Ph.D. Digna Rueda-Roa, Ph.D.



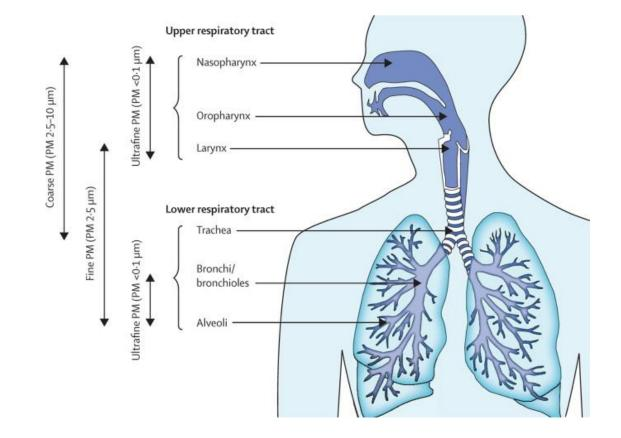
Aluisio Pimenta, PhD, PE

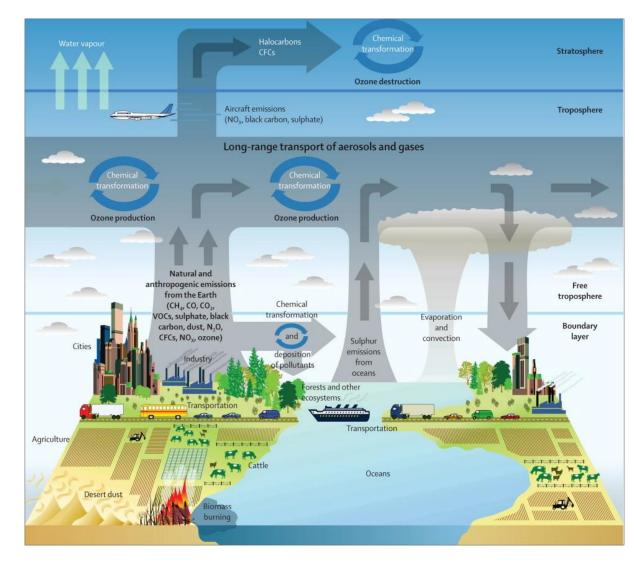
Ana Patricia Ortiz, MPH, PhD

# Saharan Dust Early Warning System: Protecting public health in Puerto Rico

- Over 20 million tons of mineral dust from Africa are transported every year by the Trade Winds over the Atlantic Ocean, reaching South and North America, Caribbean Sea nations, and US territories between May and August every year.
- In the Caribbean islands, dust is associated with increased to excessive risk of emergency room visits and hospitalizations related to respiratory diseases.
- On the other hand, the coronavirus SARS-CoV-2 responsible for the present COVID-19 pandemic increases the risk of mortality due to severe respiratory illness and cardiac injury.
- Our transdisciplinary team proposes to examine these interactions and help understand whether specific African dust transport events lead to higher or lower COVID-19 cases or exacerbate health effects.

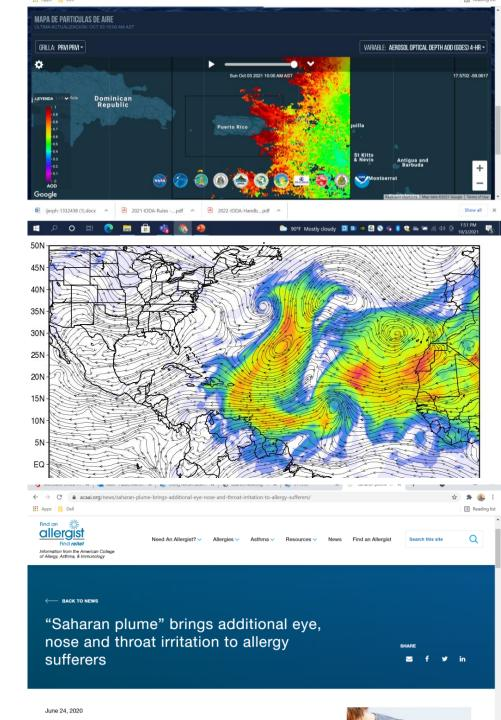
Guarnieri, M., Balmes, J.R. 2014. Outdoor air pollution and asthma. DOI:https://doi.org/10.1016/S0140-6736(14)60617-6. Lancet 2014; 383: 1581–92



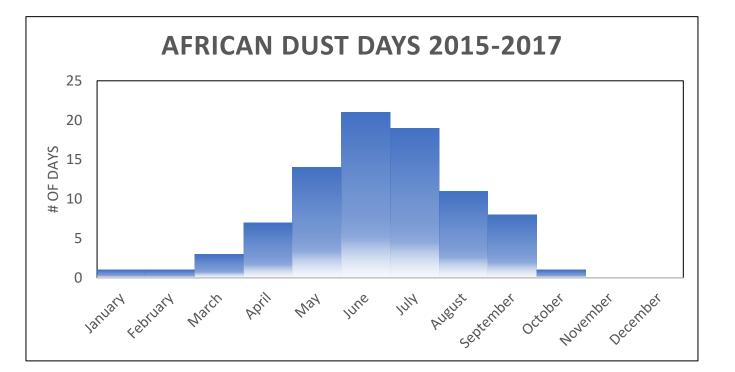


# What is Saharan Dust and its seasons in the Caribbean?

- The mineral dust particles that reach us in the Americas from Africa could contain minerals, organic matter, marine salts, viruses and bacteria.
- Dust Clouds are aerosols, small solid and liquid particles suspended in the atmosphere.
- Examples of aerosols include windblown dust, sea salts, volcanic ash, smoke from fires, and factory pollution.
- These particles are important because they can affect the climate, ecosystems and people's health.



### Dust "seasons" in the Caribbean

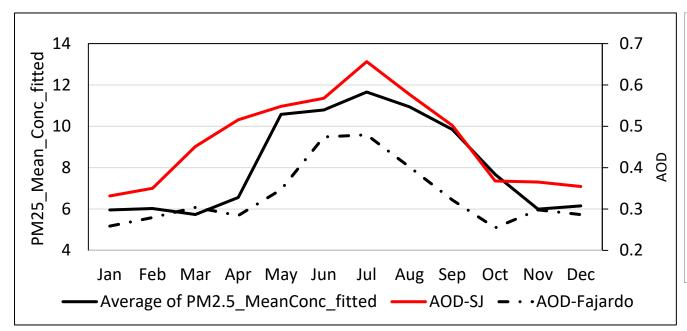


	#'s of African Dust Events	75th Percentile	90thPercentile	95th Percentile	99.9th Percentile
Autumn	1	5	0	0	0
Spring	10	3	1	0	0
Summer	73	72	32	17	1
Winter	2	1	0	0	0

Dust Season in the Caribbean occurs between May and September. (Summer)

The most intense months in Puerto Rico are between the months of June to August.

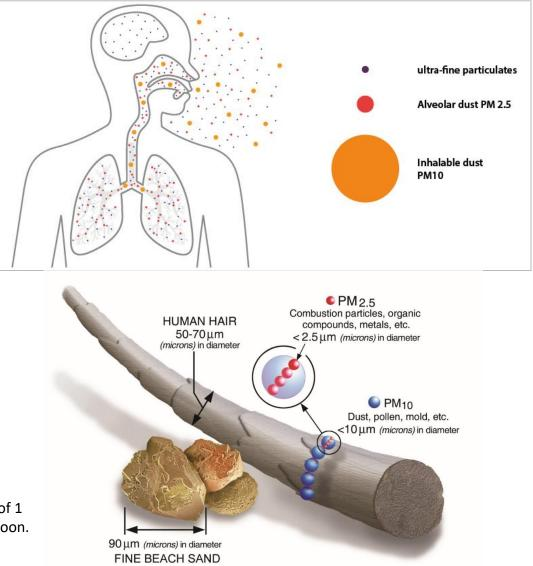
#### Aerosol Optical Depth and PM2.5 seasonal patterns



Dust is positively associated with cardiovascular and respiratory conditions in the Caribbean (Lillianne et al. 2019).

Dust outbreaks have also been associated with increased to excessive risk of emergency room visits and hospitalizations related to asthma in children in Trinidad & Tobago (Gyan et al., 2005), Guadeloupe (Cadelis et al., 2015), and Grenada (Akpinar-Elci et al., 2015).

An optical thickness of less than 0.1 indicates a crystal clear sky with maximum visibility, while a value of 1 indicates the presence of aerosols so dense that people would have difficulty seeing the Sun, even at noon. Journal of the American College of Cardiology Volume 72, Issue 17, October 2018 DOI: 10.1016/j.jacc.2018.07.099



# ESO Data

Data Source/Sensor	Variable	Temporal Resolution	Period
	AOD (n=1539)		2012-2020
Visible Infrared Imaging Radiometer Suite (VIIRS)	<mark>SAE</mark> (n=1512)	Daily	
	<mark>MC</mark> (n=1368)		
Multi-scale Ultra-high Resolution Sea Surface Temperature	SST (n=1536)	Daily	2012-2020
MODIS-Aqua: Land Surface Temperature	LSTd (n=921)	Deile	2012-2020
	LSTn (n=895)	Daily	
	UTCI (n=1539)		
ERA5-HEAT (Human thErmAl comforT)	HI (n=1539)	Daily	2012-2020
	T2M (n=1539)	-	







#### EARTH FLEET



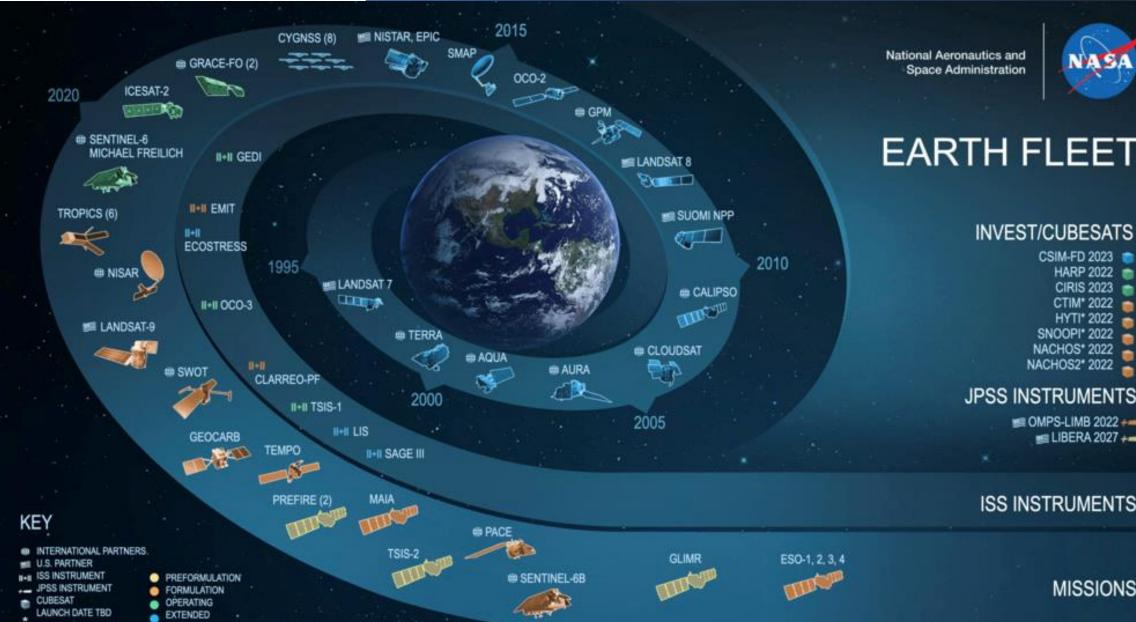
- CSIM-FD 2023 💼
- HARP 2022
- CIRIS 2023 m
- CTIM\* 2022
- HYTI\* 2022
- SNOOPI\* 2022
- NACHOS\* 2022

#### JPSS INSTRUMENTS

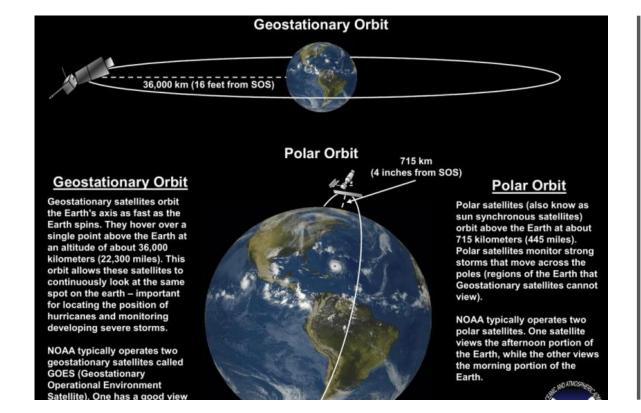
MPS-LIMB 2022+-# LIBERA 2027 +---

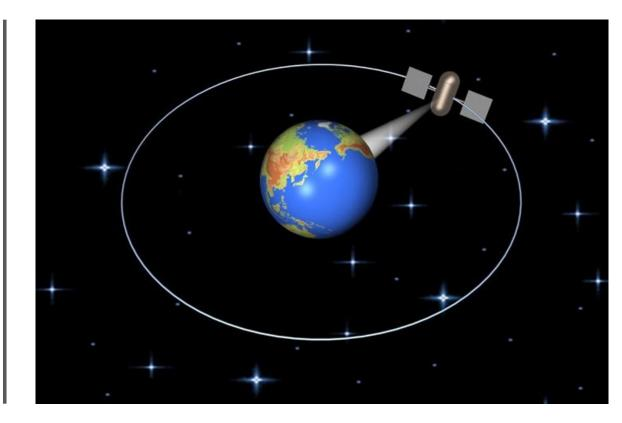
#### **ISS INSTRUMENTS**

MISSIONS



#### Earth Observatory (geostationary vs non geostationary)





# Impacting Decision Making Activities:

Co-design strategies and solutions by engaging scientist and public health officials in all project phases. Communicating Risks and working with end-users



#### POLVO DEL SAHARA Y ASMA

El Polvo del Sahara es uno de los factores ambientales asociado a complicaciones respiratorias. Estas nubes pueden contener viruses, bacterias, materia orgánica, esporas de hongos, entre otros, que a su vez, se consideran provocadores del asma.

El asma es una enfermedad crónica que se caracteriza por la inflamación y estrechamiento de las vías respiratorias, produciendo un exceso de mucosidad que dificulta el paso del aire.



0

SALUD

En Puerto Rico, aproximadamente:



1 de cada 6 niños tiene asma actual

proyectoasmapr@gmail.com

1 de cada 10 adultos tiene asma actual

Ante eventos asociados al polvo del Sahara, es importante que todas las personas tomen precauciones, especialmente aquellas que padecen de enfermdades respiratorias.

- Use sus medicamentos de mantenimiento, y tenga disponible los medicamentos de rescate.
- Limite sus actividades al aire libre. Si necesita salir, haga uso de mascarilla y gafas.

www.proyectoasmapr.com

• Manténgase hidratado.

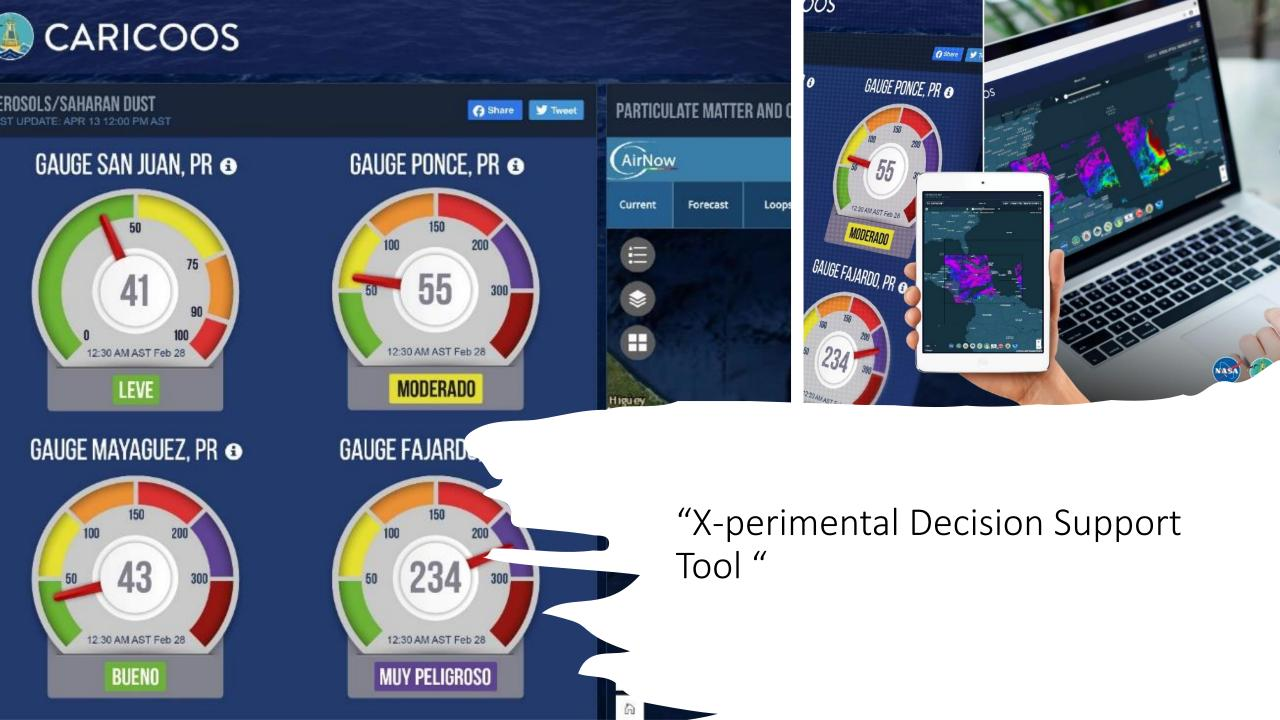


*Mariane Alvarado López, MPHE, CHES®, CGG* Educadora en Salud del Programa de Manejo y Control del Asma

**Departamento de Salud de Puerto Rico** División de Prevención y Control de Enfermedades Crónicas Secretaría Auxiliar para la Promoción de la Salud

<u>mariane.alvarado@salud.pr.gov</u> <u>www.salud.gov.pr</u> <u>http://www.proyectoasmapr.com</u> Teléfono: (787) 765-2929 Ext. 4157

Puerto Rico Department of Hazard and Vulnerability Assessment (every 5 years).



GOES-16: daily datasets: Experimental NRT AOD daily composite created from ABI L2 data from GOES-16. Fields generated by Atlantic OceanWatch node at NOAA/AOML

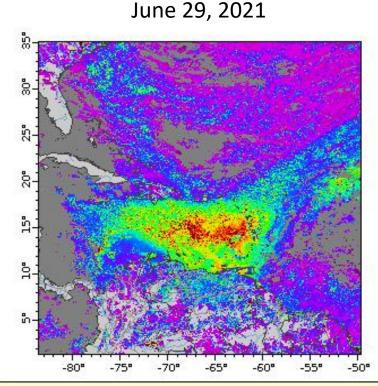
July 07, 2021

ò.

-80°

-75°

-70°




-60\*

-55\*

-50°

-65°

ABI L2+ Aerosol Optical Depth at 550 nm (1) Experimental NRT AOD daily composite created from ABI L2 data from GOES-16. Fields generated by Atlantic OceanWatch node at NOAA/AOML (2021-07-07T00:00:002) Data courtesy of USDOC/NOAA/OAR/AOML/PHOD



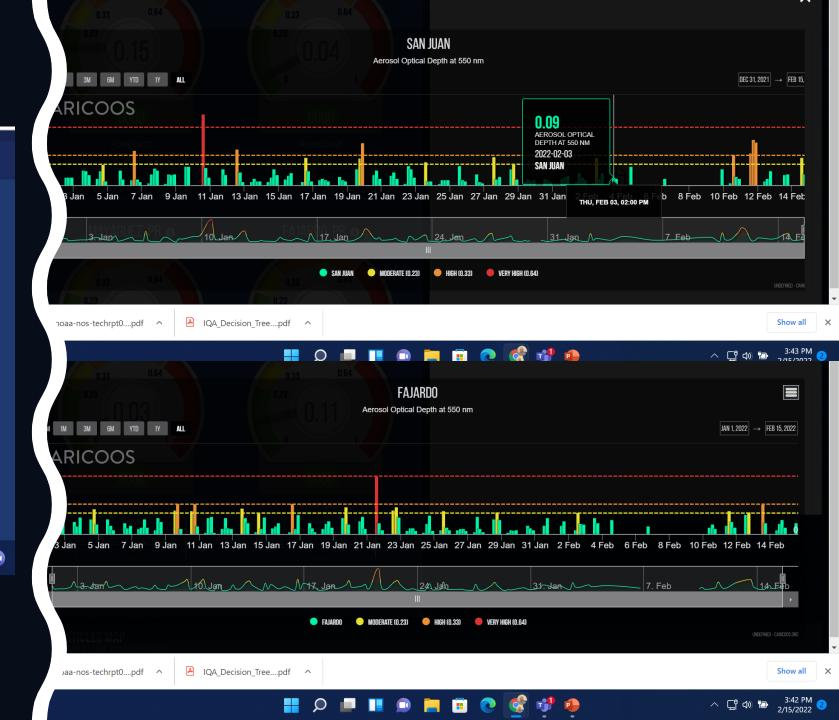
ABI L2+ Aerosol Optical Depth at 550 nm (1) Experimental NRT AOD daily composite created from ABI L2 data from GOES-16. Fields generated by Atlantic OceanWatch node at NOAA/AOML (2021-06-29T00:002) Data courtesy of USDOC/NOAA/OAR/AOML/PHOD





# October 3<sup>rd, 2021</sup>





### October 13, 2022

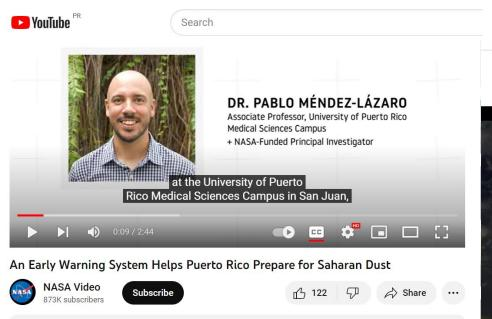




\* Today, expect mainly hazy skies. These images contain some information about the Saharan Dust and health suggestions.

Hoy, se espera que el cielo esté mayormente brumoso. Estas imagenes contienen información sobre el polvo del Sahara y algunas sugerencia de salud.





#### 1.9K views 2 weeks ago

Puerto Ricans can breathe easier thanks to the work of John Haynes, program manager of the NASA Earth Applied Sciences Health and Air Quality program area, and Pablo Méndez-Lázaro, an associate professor at the University of Puerto Rico Medical Sciences Campus in San Juan, and principal investigator for thi ...more



EARTH SCIENCE APPLIED SCIENCES

ABOUT WHAT WE DO OUR IMPACT JOIN THE MISSION

Q

#### PEOPLE Tracking Saharan Dust to Safeguard Public Health

PROGRAM AREA: HEALTH & AIR QUALITY

### CARICOOS Facebook

#### HOW DOES The saharan dust Affect you?

Evidence suggests that high exposure to these aerosols can cause asthma, cardiovascular events, and other serious health problems.

Did you know that our Aerosol Tool can help you monitor it?

# Check out our tool at AEROSOLS.CARICOOS.ORG

to get the current measurement and forecasts for your hometown, the Caribbean & the entire North Atlantic

## PR=CLIMAH ( CARICOOS

# WHAT DOES THE TOOL DO?

The Aerosol Tool monitors air quality by tracking Saharan dust particles as they travel towards the Caribbean.

Want to see what it looks like?







Area Forecast Discussion Issued by NWS San Juan, PR

 Current Version | Previous Version | Text Only | Print | Product

 List | Glossary Off

 Versions: 1 2 3 4 5 6 7 8 9 10 11 12 13 14 15 16 17 18 19 20 21 22 23 24 25 26 27 28 29 30

000 FXCA62 TJSJ 072012 AFDSJU

Area Forecast Discussion National Weather Service San Juan PR 412 PM AST Thu Oct 7 2021

.SYNOPSIS...

Saharan dust will result in hazy skies through at least e the weekend. However, afternoon activity may still develo the northwestern quadrant of Puerto Rico. <u>Unsettled</u> weath conditions are expected for the first half of the next wo <u>Seas</u> are gradually improving, but still remaining a little

#### & &

.SHORT TERM...Tonight through Saturday...

A surface high pressure over the central Atlantic will ma moderate east-southeast wind flow through the next severa. At the mid-levels, a <u>ridge</u> holds just west of Puerto Rico at the upper levels, a <u>trough</u> lingers north of the island: <u>infrared satellite imagery</u> shows small areas of clouds ad toward the region. The high resolution models have some o areas reaching portions of the U.S. Virgin Islands and ea southeast Puerto Rico, but with <u>rainfall</u> accumulation main one inch.

On Friday, a drier <u>air mass</u> east of the <u>Leeward</u> Islands a evident in Total <u>Precipitable Water</u> from <u>GOES</u>-16 will rea local islands, with values falling to 1.3 to 1.5 inches. ' mass also contain Saharan dust, that will linger at least early in the weekend, hence hazy skies are expected. Each Friday and Saturday, passing showers may move over portio eastern Puerto Rico and the U.S. Virgin Islands through t then in the afternoon showers with <u>isolated</u> thunderstorms develop over the interior and northwestern Puerto Rico.

# October 07, 2021

## Media Coverage

<u>https://www.primerahora.com/noticias/puerto-rico/notas/insalubre-la-calidad-del-aire-ante-presencia-de-polvo-del-sahara/</u>

• <u>https://www.noticel.com/el-tiempo/20211009/continua-insalubre-el-indice-de-calidad-del-aire/</u>

• <u>https://www.elnuevodia.com/noticias/el-tiempo/notas/la-calidad-de-aire-amanece-insalubre-en-varias-partes-de-puerto-rico/</u>

• <u>https://www.elnuevodia.com/noticias/locales/notas/densa-bruma-que-afecta-a-puerto-rico-desde-hace-una-semana-deteriora-la-calidad-del-aire/</u>

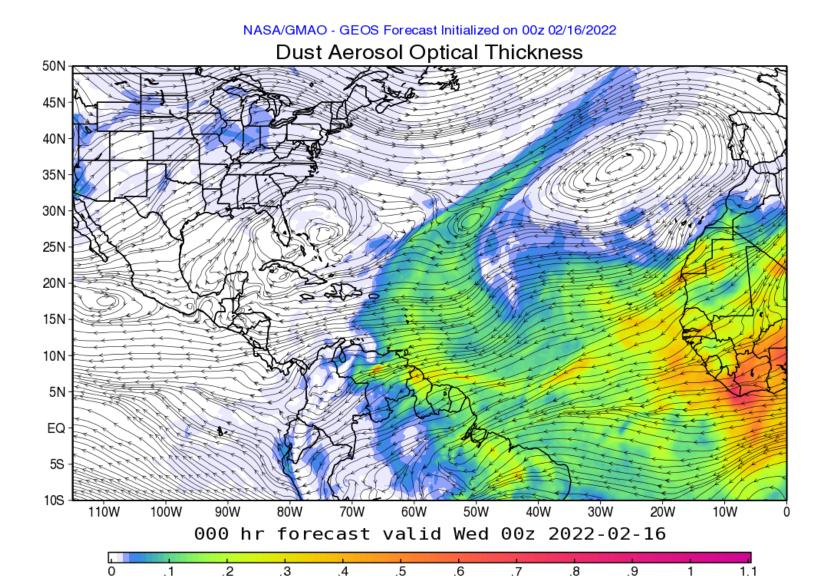








### October 07, 2021



#### February 15-16, 2022

Programa de Asma de Puerto Rico

Aquí le compartimos nuevamente información importante sobre el Polvo del Sahara. #AsmaPR #DepartamentodeSalud #ProgAsma



www.proyectoasmapr.com programa.asma@salud.pr.gov

3:46 🕜 🛅 💀 🚥 🔂 📥

N 🖘 💷 23% 🖿

Programa de Asma de Puerto Rico \*\*\* 131 followers 8h

El particulado de polvo del Sahara provocará mucho calor y nubosidad toda la semana, y se espera que este patrón se extienda durante el resto de la semana laboral.

Tome medidas de prevención utilizando sus medicamentos de control para evitar crisis asmática y tenga listo su medicamento de rescate. Utilice mascarilla y gafas si planea realizar actividades al aire libre. #AsmaPR #ProgAsma #DepartamentodeSalud

#### ARENA y POLVO DEL SAHARA llega al Caribe

La nube de arena y polvo que llega a América desde el desierto del Sahara puede causar enfermedades al ser humano y daños a algunos ecsistemas. Sin embargo también contribuye al crecimiento de selvas amazónicas.

7,500 km

es el recorrido de

nube de polvo y arena

#### Recorrido

is nubes se desplazan desde África por s vientos alisios (dirección oeste) y una parte de estas avanza por las islas Canarias y afecta a varios países Europeos mientras otras van por el Atlántico y llegan al Mar Caribe.

Sabías que.



las partículas del polvo al Mar Caribe.

Medidas de Prevención contra el "Polvo del Sahara" • Tener disponible sus medicinas. • Mantenerse hidratado. • Usar ropa ligera. • Evitar actividades al aire libre.







Co-design strategies and solutions by engaging scientist and public health officials in all project phases.



>400,000 people impacted

Project Title (long version): Study of Imminent Interactions between SARS-CoV-2 (COVID-19), Air Quality due to Saharan Dust and Urban Aerosols, and Social-Environmental Factors in Puerto Rico in summer 2020: Proxies of Health Risks in Small Island States in the Caribbean Region. NASA Grant Number 80NSSC20K1588

- Funding Opportunity: Rapid Response and Novel Research in Earth Science NNH20ZDA001N-RRNES
- Investigators: Pablo Méndez-Lázaro (PI), Frank Muller-Karger (Co-I), Ana P. Ortiz-Martínez (Co-I), Cynthia Pérez-Cardona (Co-I), Daniel Otis (Co-I), David De Angel Solá (Co-I), Benjamin Bolaños (Co-I).
- Institutions: University of Puerto Rico-Medical Sciences Campus, Graduate School of Public Health, San Juan-Puerto Rico (http://sp.rcm.upr.edu/); University of South Florida, College of Marine Science (http://www.marine.usf.edu/), St. Petersburg, Florida

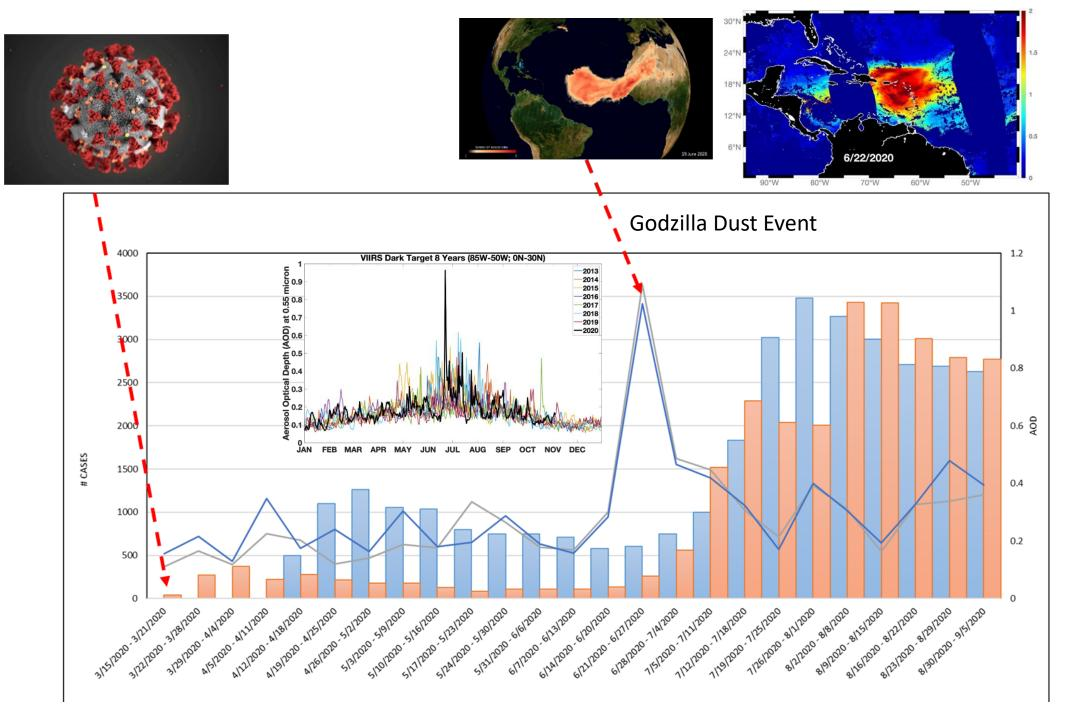
Study of Imminent Interactions between SARS-CoV-2 (COVID-19), Air Quality due to Saharan Dust and Urban Aerosols, and Social-environmental Factors in Puerto Rico in summer 2020: Proxies of Health Risks in Small Island States in the Caribbean Region (80NSSC20K1588)

In the Caribbean islands, Saharan dust is associated with increased to excessive risk of emergency room visits and hospitalizations related to respiratory diseases. On the other hand, the coronavirus SARS-CoV-2 responsible for the present COVID-19 pandemic increases the risk of mortality due to severe respiratory illness and cardiac injury. The goal of the proposed work is to expand the scope of a current NASA-sponsored African dust research (80NSSC19K0194) to better understand possible interactions between COVID-19, Saharan dust, and environmental factors (air temperature, sea surface temperature, and precipitation) in Puerto Rico. Study of Imminent Interactions between SARS-CoV-2 (COVID-19), Air Quality due to Saharan Dust and Urban Aerosols, and Socialenvironmental Factors in Puerto Rico in summer 2020: Proxies of Health Risks in Small Island States in the Caribbean Region

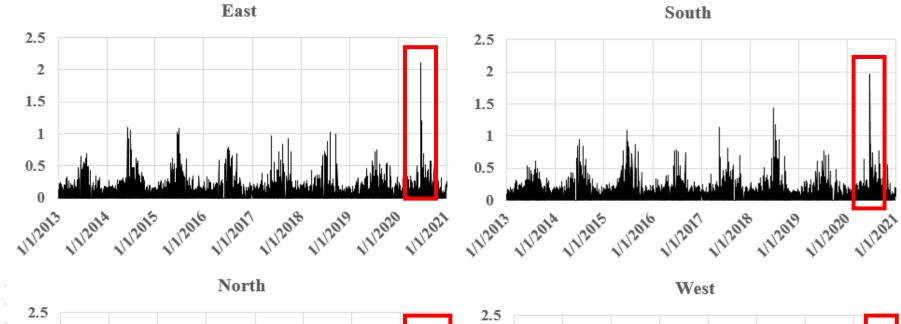
- Designed and implemented (Cross sectional study) qualitative instruments aiming to capture physicians and patients' risks, barriers, and vulnerabilities.
  - Physicians N=55
  - Patients COVID-19 confirmed cases N=104
  - IRB-Protocol Number B1540520
- Emergency Room Visits and Hospitalizations-2020-2021
  - COVID-19 Weekly 2020-2021
  - Weekly in specific diseases of the respiratory system.

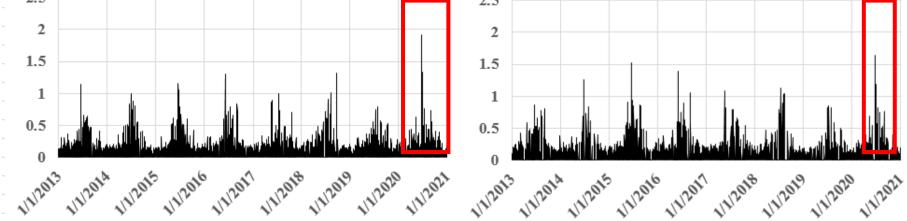
- All Causes Excess Mortality Analysis Islandwide (weekly 2015-2020) Including COVID-19
  - Weekly average deaths during 2015-2020: overall and by season
  - Weekly average deaths during 2015-2020: overall by year of death for each season
  - Weekly average during 2015-2020 in specific diseases of the respiratory system.
  - COVID-19 Mortality Analysis (weekly 2020)
  - RR adjusted by environmental data (weekly 2015-2020)

#### 1<sup>st</sup> COVID-19 Confirmed Case In Puerto Rico

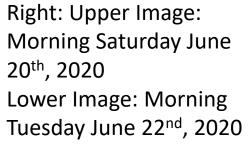


#### Godzilla Dust Event: Summer 2020



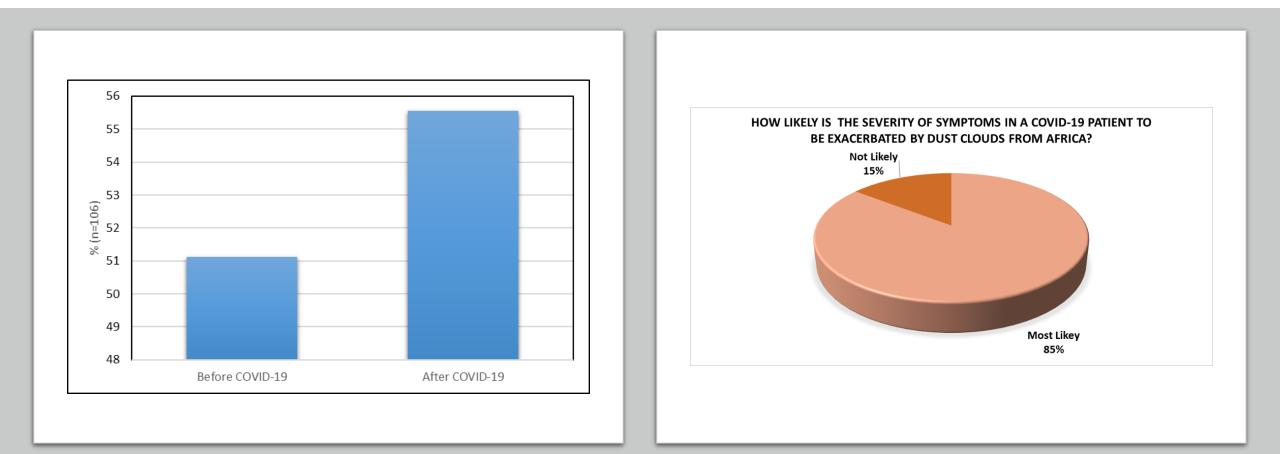


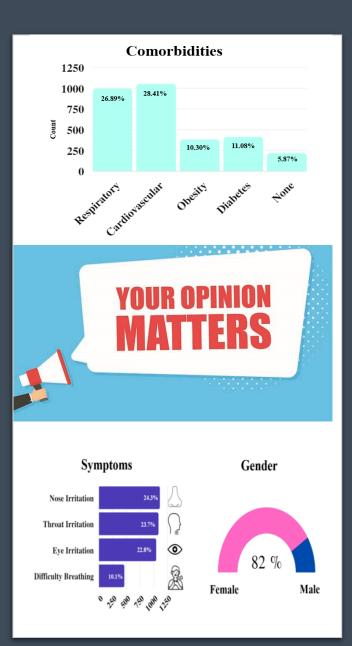
Left: Upper picture June Tuesday June 23dr, 2020 9:30am (AST) Lower Image Saturday June 20<sup>th</sup>, 2020 9:30am (AST)





- Females >55 years of age were more likely to be concern about Saharan Dust
- Females were more susceptible to Saharan Dust after being diagnosed with COVID-19.
- Participants positive to COVID-19 and with at least another pre-existing health condition are more likely to be affected by Saharan Dust





#### Godzilla Dust Event: Summer 2020 (Survey)

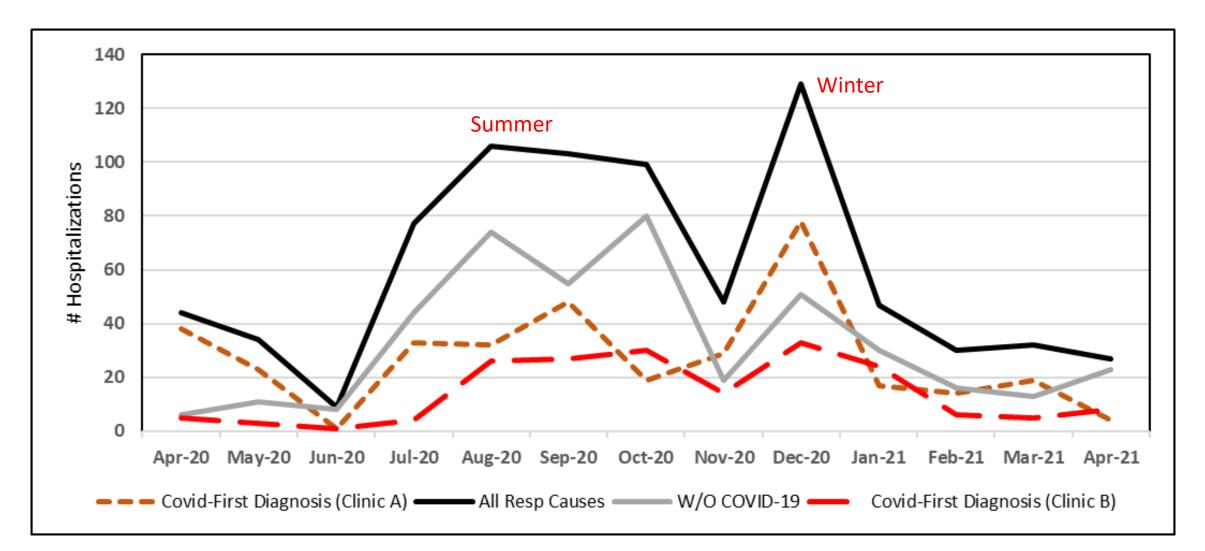
- 1500 participants: most respondents were females (82%), 65% had a history of at least one chronic condition.
- Nearly 90% indicated that Saharan dust affected the health status of both respondents and their family members.
- Asthma was the most reported condition (55%).
- However, only 12% reported a physician's visit due to Saharan dust complications. Moreover, nearly two-thirds expressed concern regarding their family's welfare during the Saharan dust events.
- Individuals with Comorbidities are 14.37% more likely to need medical services in Saharan dust events.
- Over half (57%) reported that the Saharan dust always or frequently affected their health, causing postnasal drip, cough, red or itchy eyes, shortness of breath, and fatigue.

#### Public Health Data ER & HA

- March 2020 to March 2021:
- U07.1 = confirmed COVID-19
- J12.89 = pneumonia due to other viral pathogen
- J12.82 = pneumonia due to SARS-CoV-2
- J12.81 = pneumonia due to SARS-Associated coronavirus
- M35.81 = MIS-C
- Z86.16 = personal history of COVID-19
- Z20.828 = contact and suspected exposure to viral pathogen
- Z20.822 = contact and suspected exposure to SARS-CoV-2
- B97.2 = Coronavirus as the cause of diseases classified elsewhere
- B97.21 = SARS-associated coronavirus as the cause of diseases classified elsewhere
- B97.29 = Other coronavirus as the cause of diseases classified elsewhere
- We additionally requested the list generated include whether these diagnoses had also been added to each patient's problem list, as a means of expediting record review: I25.1, I50, I21 & I25.2 , I10 & I15, I60-I69, E10, E12, J45, J41-44, E66, G30-32, F33 & N18.

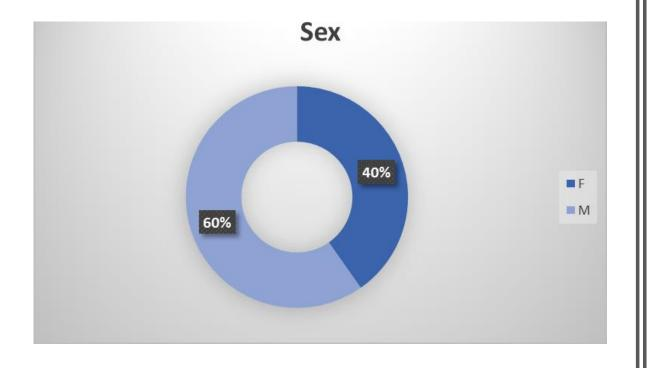
### Databases and Sources

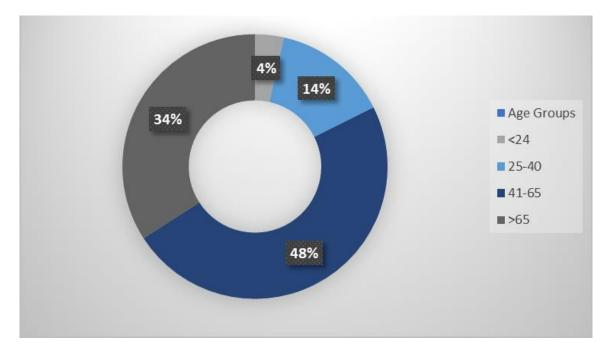
- Non\_Acc: Non-Accidental Mortality Accumulated for the day of PM2.5 measurement
- Cardio: Cardiovascular Mortality Accumulated for the day of PM2.5 measurement
- Resp: Respiratory Mortality Accumulated for the day of PM2.5 measurement
- Resp\_NoFlu: Respiratory Mortality without Flu cases for the day of PM2.5 measurement
- PM2.5\_Mean\_Conc\_Stations: Mean of the Fajardo, Guaynabo and Bayamon Stations
- Tmax: Associated Maximum Temperature to Date variable
- Sahara: Dichotomous variable that indicates if the corresponding date had a Saharan dust event
- HeatIndex: Associated Maximum Heat Index to Date variable
- Year: Associated year of Date variable
- Population: Population of people 65 years and over in the northeast region of Puerto Rico
- VIIRS data Aerosol Products from Dark Target algorithm, version 1:



Behavioral risk factor







Study of Imminent Interactions between SARS-CoV-2 (COVID-19), Air Quality due to Saharan Dust and Urban Aerosols, and Socialenvironmental Factors in Puerto Rico in summer 2020: Proxies of Health Risks in Small Island States in the Caribbean Region

	San Juan City Hospital (n=134)	Trauma Hospital (n=346)	University District Hospital (n=123)	Outpatient Clinics (n=1729)	Total (n=2332)	
			n (%)			
Gender						
Female	66 (49.3)	167 (48.3)	60 (48.8)	994 (57.5)	1287 (55.2)	
Male	68 (50.7)	179 (51.7)	63 (51.2)	735 (42.5)	1045 (44.8)	
Age Group (years)						
0-17	7 (5.2)	2 (0.6)	6 (4.9)	2 (0.1)	17 (0.7)	
18-29	26 (19.4)	38 (11)	15 (12.2)	266 (15.4)	345 (14.8)	
30-39	19 (14.2)	53 (15.3)	17 (13.8)	340 (19.7)	429 (18.4)	
40-49	21 (15.7)	71 (20.5)	19 (15.4)	540 (31.2)	651 (27.9)	
50-64	38 (28.4)	106 (30.6)	27 (22)	502 (29)	673 (28.9)	
65-74	17 (12.7)	41 (11.8)	15 (12.2)	75 (4.3)	148 (6.3)	
75-84	4 (3)	26 (7.5)	17 (13.8)	3 (0.2)	50 (2.1)	
85 and over	2 (1.5)	9 (2.6)	7 (5.7)	1 (0.1)	19 (0.8)	
Stay of Length (days)	8.7	0.9	16.8	0	1.5	


Study of Imminent Interactions between SARS-CoV-2 (COVID-19), Air Quality due to Saharan Dust and Urban Aerosols, and Socialenvironmental Factors in Puerto Rico in summer 2020: Proxies of Health Risks in Small Island States in the Caribbean Region

	External Clinics	Trauma Hospital	University District Hospital	S.J. City Hospital	All Hospitals		
Jan	0	0	0	0	0		
Feb	0	0	0	0	0		
Mar	0	167	4	4	175		
Apr	0	20	5	3	28		
May	0	14	1	1	16		
Jun	0	2	1	4	7		
Jul	85	21	17	20	143		
Aug	380	22	11	19	432		
Sep	353	12	22	27	414		
Oct	187	12	11	11	221		
Nov	411	24	28	27	490		
Dec	313	52	23	18	406		

#### Study of Imminent Interactions between SARS-CoV-2 (COVID-19), Air Quality due to Saharan Dust and Urban Aerosols, and Socialenvironmental Factors in Puerto Rico in summer 2020: Proxies of Health Risks in Small Island States in the Caribbean Region

ICD-10-CM Group	Description/Category		University District Hospital Trau			(	Overall		
	Description/Category	n (%)					N (%)		
A00-B99	Certain infections and parasitic diseases	19	(5.4)	150	(9.0)	169	(8.3)		
C00-D49	Neoplasms	14	(4.0)	7	(0.4)	21	(1.0)		
D50-D89	Diseases of the blood and blood-forming organs and certain disorders involving the immune mechanism	8	(2.3)	4	(0.2)	12	(0.6)		
E00-E89	Endocrine, nutritional and metabolic diseases	17	(4.8)	61	(3.6)	78	(3.8)		
F01-F99	Mental, Behavioral and Neurodevelopmental disorders	16	(4.5)	13	(0.8)	29	(1.4)		
G00-G99	Diseases of the nervous system	14	(4.0)	11	(0.7)	25	(1.2)		
Н00-Н59	Diseases of the eye and adnexa	5	(1.4)	3	(0.2)	8	(0.4)		
H60-H95	Diseases of the ear and mastoid process			1	(0.1)	1	(.05)		
100-199	Diseases of the circulatory system	27	(7.6)	77	(4.6)	104	(5.1)		
J00-J99	Diseases of the respiratory system	25	(7.1)	98	(5.9)	123	(6.1)		
K00-K95	Diseases of the digestive system	23	(6.5)	10	(0.6)	33	(1.6)		
L00-L99	Diseases of the skin and subcutaneous tissue	6	(1.7)	7	(0.4)	13	(0.6)		
M00-M99	Diseases of the musculoskeletal system and connective tissue	13	(3.7)	12	(0.7)	25	(1.2)		
N00-N99	Diseases of the genitourinary system	16	(4.5)	14	(0.8)	30	(1.5)		
000- 09A	A Pregnancy, childbirth, and puerperium	44	(12.4)	1	(0.1)	45	(2.2)		
P00-P96	Certain conditions originating in the perinatal period	5	(1.4)			5	(0.2)		
Q00-Q99	Congenital malformations, deformations and chromosomal abnormalities	3	(0.8)	2	(0.1)	5	(0.2)		
R00-R99	Symptoms, signs, and abnormal clinical laboratory findings, not else where classified	17	(4.8)	308	(18.4)	325	(16)		
S00-T88	Injury, poisoning, and certain other consequences of external causes	22	(6.2)	73	(4.4)	95	(4.7)		
U00-U85	Codes for special purposes	1	(0.3)	248	(14.8)	249	(12.3)		
V00-Y99	External causes of morbidity	10	(2.8)	141	(8.4)	151	(7.4)		
Z00-Z99	Factors influencing health status and contact with health services	49	(13.8)	434	(25.9)	483	(23.8)		

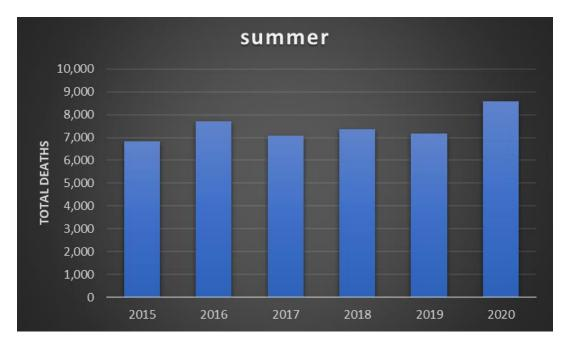
#### 1<sup>st</sup> COVID-19 Confirmed Case In Puerto Rico



- Stata
- 9 environmental variables
- 18 environmental indices
- Retrieved mostly from NASA (MODIS, VIIRS, Sentinel)

	heati~an	heati~in	hi_cli~x	airte~an	airte∼in	airtem~x	utci_~in	utci_c~x	utci_~an	angstr~s	mc_viirs	precip~5
heatindex~an	1.0000											
heatindex~in	0.9975	1.0000										
hi_clima_d~x	0.9967	0.9912	1.0000									
airtemp_c~an	0.9901	0.9901	0.9851	1.0000								
airtemp_c~in	0.9871	0.9912	0.9795	0.9946	1.0000							
airtemp_cl~x	0.9788	0.9771	0.9767	0.9929	0.9783	1.0000						
utci_clim~in	0.8614	0.8623	0.8650	0.8390	0.8522	0.8070	1.0000					
utci_clima~x	0.7795	0.7809	0.7844	0.7579	0.7700	0.7282	0.9504	1.0000				
utci_clim~an	0.8665	0.8653	0.8707	0.8416	0.8552	0.8084	0.9896	0.9599	1.0000			
angstrom_v~s	-0.4269	-0.4199	-0.4285	-0.4108	-0.4106	-0.4168	-0.1662	-0.0451	-0.1726	1.0000		
mc_viirs	0.4416	0.4362	0.4396	0.4221	0.4303	0.4173	0.2214	0.1333	0.2435	-0.7891	1.0000	
precip_chr~5	0.2444	0.2386	0.2661	0.2231	0.2051	0.2307	0.3539	0.3163	0.3319	-0.0154	-0.0262	1.0000
precip_chr~3	0.2335	0.2278	0.2552	0.2136	0.1953	0.2223	0.3449	0.3073	0.3215	-0.0112	-0.0315	0.9977
mursst_3x3	0.8788	0.8805	0.8795	0.8947	0.8840	0.8896	0.8772	0.8460	0.8721	-0.1051	0.1146	0.3300
mursst_5x5	0.8790	0.8807	0.8797	0.8949	0.8842	0.8898	0.8773	0.8461	0.8723	-0.1055	0.1151	0.3299
lstn	0.9174	0.9118	0.9199	0.9193	0.9168	0.9053	0.8109	0.7396	0.8163	-0.3662	0.3425	0.2404
lstd	0.4302	0.4125	0.4309	0.3704	0.3846	0.3380	0.3376	0.2841	0.3744	-0.3659	0.3442	-0.0285
aod550_viirs	0.4649	0.4563	0.4654	0.4413	0.4495	0.4314	0.2733	0.1758	0.2928	-0.7417	0.9118	0.0472

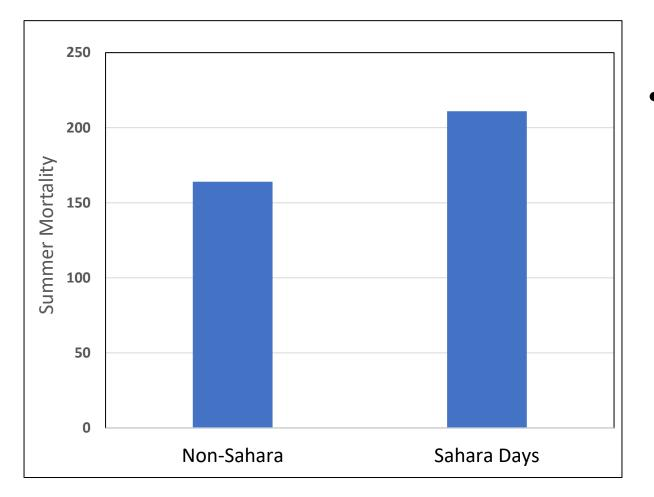
### Deaths per year of death and season



Deaths per year of death and season spring dyr | winter autumn Total summer 2015 | 6,937 6,828 7,590 6,768 | 28,123 8,113 7,691 7,478 6,375 | 29,657 2016 | 7,410 9,451 7,164 | 2017 | 7,095 31,120 2018 | 8,240 7,356 7,206 6,425 | 29,227 7,885 7,236 7,298 | 29,606 2019 I 7,187 6,463 8,573 8,166 8,077 | 31,279 2020 | 45,848 44,730 47,127 42,107 | Total | 179,012 COVID-19

Hurricane Irma & Maria

# Respiratory Mortality 2015-2017: Dust Days vs Non Dust Days



 dust concentration increase in the Caribbean between May and September. These plumes are positively associated to respiratory (without flu causes) mortality with a relative risk of 1.23 (CI 95%: 1.03, 1.47) when adjusted for PM 2.5 and Air Surface Maximum Temperature.

• A total of 10,070 deaths occurred in Puerto Rico during the study period. Strong evidence suggests that the heat effect, dust clouds and spores cause an excess risk of non-accidental mortality. Cardiovascular diseases and respiratory conditions were the primary causes of death most associated with elevated temperatures, aerosol optical depth and spores.

- The average number of weekly deaths due **to Covid-19** in decile 5 of **UTCI** is **6 times higher** than the decile 1 of UTCI. This excess was statistically significant (p<0.05).
- The average number of weekly deaths due to **Covid-19** in decile 5 of **FUNGAL SPORES** is **6.47 times higher** than the decile 1 of FUNGAL SPORES. This excess was statistically significant (p<0.05).
- The average number of weekly deaths due to Covid-19 for values of UTCI > 27.93 is 97% higher than for values of UTCI ≤ 27.93, after adjusting for age. This excess was statistically significant (p<0.05).</li>

- The average number of weekly deaths due to **ischemic heart disease** in quintile 5 of **AOD550 is 11%** higher than the quintile 1 of **AOD550**. This excess was statistically significant (p<0.05).
- The average number of weekly deaths due to ischemic heart disease in quintile 5 of AOD550 is 9% higher than the quintile 1 of AOD550, after adjusting for age and year of death. This excess was statistically significant (p<0.05).</li>

• A total of 10,070 deaths occurred in Puerto Rico during the study period. Strong evidence suggests that the heat effect, dust clouds and spores cause an excess risk of non-accidental mortality. Cardiovascular diseases and respiratory conditions were the primary causes of death most associated with elevated temperatures, aerosol optical depth and spores.

#### • Pneumonia

- The average number of weekly deaths due to pneumonia in quintile 5 of heat index is 10% (REadjusted: 1.10, 95% CI: 1.03-1.17) higher than the quintile 1 of heat index, after adjusting for age, sex, and year of death. This excess was statistically significant (p<0.05).
- The average number of weekly deaths due to pneumonia in quintile 5 of UTCI is 11% (REadjusted: 1.11, 95% CI: 1.05-1.18) higher than the quintile 1 of UTCI, after adjusting for age, sex, and year of death. This excess was statistically significant (p<0.05).
- Heart Failure
- The average number of weekly deaths due to heart failure in quintile 5 of UTCI is 13% (REadjusted: 1.13, 95% CI: 1.08-1.18) higher than the quintile 1 of UTCI, after adjusting for age, sex, and year of death. This excess was statistically significant (p<0.05).

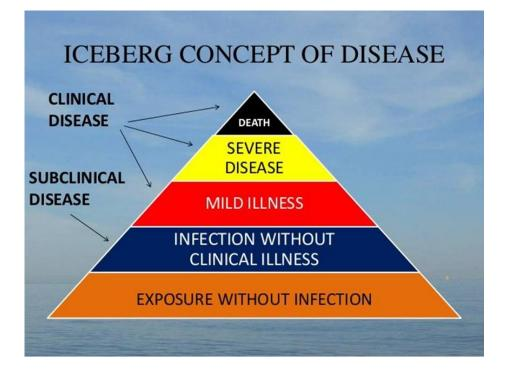
#### • Ischemic Heart Disease

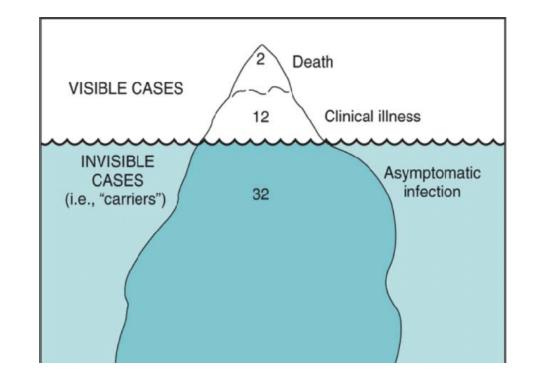
- The average number of weekly deaths due to ischemic heart disease in quintile **5 of aod550 is 10%** (REadjusted: 1.10, 95% CI: 1.02-1.17) higher than the quintile 1 of aod550, after adjusting for age, sex, and year of death. This excess was statistically significant (p<0.05).
- The average number of weekly deaths due to ischemic heart disease in quintile 5 of UTCI is 8% (REadjusted: 1.08, 95% CI: 1.01-1.15) higher than the quintile 1 of UTCI, after adjusting for age, sex, and year of death. This excess was statistically significant (p<0.05).
- The average number of weekly deaths due to ischemic heart disease in quintile 5 of **heat index** is 9% (REadjusted: 1.09, 95% CI: 1.02-1.16) higher than the quintile 1 of heat index, after adjusting for age, sex, and year of death. This excess was statistically significant (p<0.05).

#### • Myocardial Infarction

- The average number of weekly deaths due to myocardial infarction in quintile 5 of **aod550** is 9% (REadjusted: 1.09, 95% CI: 1.03-1.15) higher than the quintile 1 of aod550, after adjusting for age, sex, and year of death. This excess was statistically significant (p<0.05).
- The average number of weekly deaths due to myocardial infarction in quintile 5 of UTCI is 7% (REadjusted: 1.07, 95% CI: 1.02-1.13) higher than the quintile 1 of UTCI, after adjusting for age, sex, and year of death. This excess was statistically significant (p<0.05).
- The average number of weekly deaths due to myocardial infarction in quintile 5 of **heat index** is 9% (REadjusted: 1.09, 95% CI: 1.03-1.15) higher than the quintile 1 of heat index, after adjusting for age, sex, and year of death. This excess was statistically significant (p<0.05).

### Disease/Injury Iceberg Phenomenon





### Considerations

- Mortality is always the tip of the iceberg.
- Findings suggest that the arrival from Saharan Dust in Puerto Rico contributes to an increase in cause-specific mortality.
- However, there are remaining questions regarding their effects on vulnerable patient populations, underlying mechanisms of action, and regional variations in both environmental and health effects.
- Better understanding of how these Dust Clouds events affect the health of the population will provide a useful tool for decision makers to address and mitigate the effects on public health.
- The enhanced Dust Early Warning System may be a crucial component in decision making during Watches and Advisories process.



### Questions!

Environmental Health Department Graduate School of Public Health University of Puerto Rico-Medical Sciences Campus PR-CLIMAH (Puerto Rico Climate and Health Research Group)

Principal Investigator: NASA Grant Number 80NSSC19K0194

Principal Investigator: NASA Grant Number 80NSSC20K1588

**Supported by:** NASA Research Announcement (NRA) NNH20ZDA001N-RRNES, Research Opportunities in Space and Earth Science (ROSES-2020), Program Element A.28 Rapid Response and Novel Research in Earth Science (RRNES).