

2018 SUMMARY

CAL FIRE

Predictive Services Sacramento

Summer 2018

CAL FIRE 2018 SUMMER PRESENTATION

- 2017 Fire Season/ Recap
- 2017-2018 Winter
- Summer 2018
 Outlook



2017 FIRE SEASON RECAP

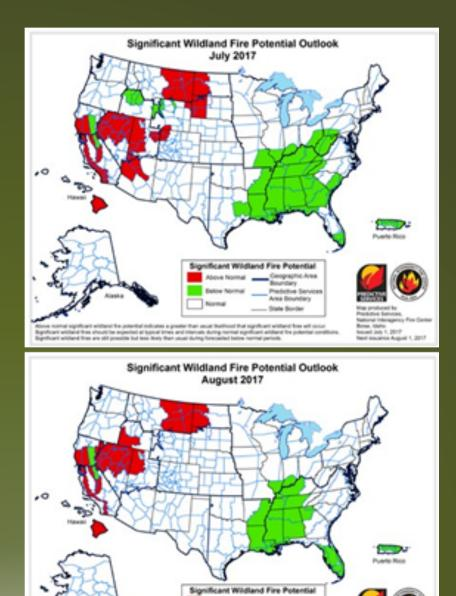


California's Carrizo Plain National Monument "super bloom" 2017 Center – Grass and oaks in Kern County National Synopsis - June through July:
Above normal significant fire potential will continue across the southern Southwest and expand into Texas and southern Nevada.

Above normal potential will also develop in northwestern Nevada and northeastern California as well as the fine fuel areas of southern California. An area of above normal potential will develop in Florida. - Significant fire potential will remain normal across the remainder of the U.S.

This Fire Season:

- Increased grass crop in the lower elevations means early and large grass fires
- Increased fuel loading in the foothills from grasses, dead brush and dead trees will increase the number and size of fires
- Higher elevation fire season will start late due to snow load. Once fuels dry, fire activity will significantly increase



priloant antiband from should be expected at lupical times and intervals during normal significant attiband fre potent priloant attiband from any off powering fod less their, their usual during forecasted before normal periods. card July 1, Mar

YEARS OF DROUGHT

- Tree mortality will still be an issue in 2017 and beyond
- It takes about three years for a tree to die. We still have 2+ more years of dying trees.



High " dead to live fuels " ratio and it is increasing

2017 NOTABLE FIRES



Northern California Wildland Fires October 2017

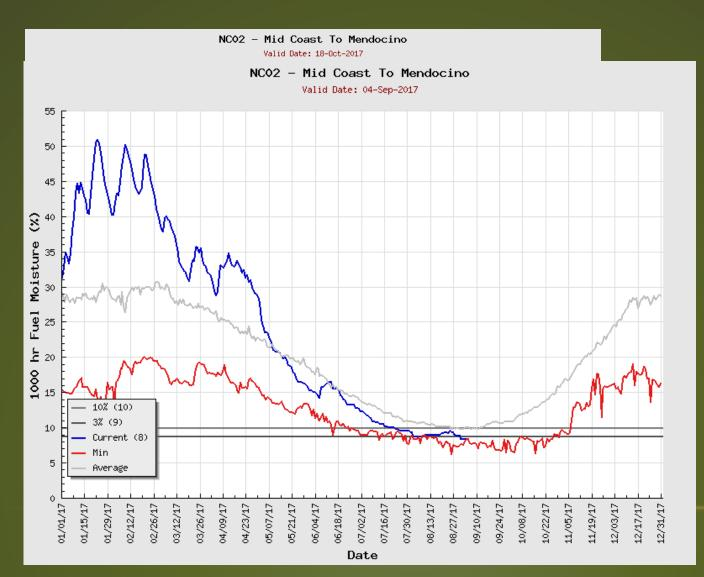
LEADING UP TO THE NIGHT OF OCTOBER 8TH 2017

Significant Wildland Fire Potential Outlook

These strong winds will also lead to Red Flag Warnings through northern and southern California until Monday afternoon.

| 2 Marine | | a it to it |
|--|-----------------------|------------------------|
| W FIRE WEATHER ALERTS | | FIRE WEATHER WATCH |
| R THE REAL PROPERTY AND A | A State of the | TED FERE CERTIFICATION |
| Salt Lake Cit | Fort Collins | 7 |
| HH C TO | A state of the second | 1 |
| Gran | Denver nd Junction | for the second |
| A TO A A A A A A A A A A A A A A A A A A | Co. Spring | |
| St. George | | |
| Children and Child | Farmington | |
| | Comto Po | |
| Flagstaff | Santa Fe | |
| Lake Havasu | Albuquerque | h . h . e. |
| | a his manual and | vinin alvolo |
| Phoenix | Carles State | |
| Yuma | | |
| | Las Cruces Ca | arisbad |
| Tucson | Las cruces | |
| and the second sec | Part St | |

LEADING UP TO THE NIGHT OF OCTOBER 8TH 2017



FIRE ACTIVITY OCTOBER 8, 2018



NORTHERN CALIFORNIA FIRES SUMMARY OCTOBER 2017

| Name - | County ¢ | Acres + | Start date ◆ | Containment date | Deaths + | Notes + | |
|---------------------------|-----------------|---------|---------------------|---------------------|----------|--|--|
| Tubbs | Napa, Sonoma | 36,807 | October 8, 2017 | October 31, 2017 | 22 | 5,643 structures destroyed, 1 injured | |
| Sulphur | Lake | 2,207 | October 9, 2017 | October 26, 2017 | | 150 structures destroyed | |
| Redwood Valley Complex | Mendocino | 36,523 | October 9, 2017 | October 26, 2017 | 9 | 545 structures destroyed, 43 injured | |
| Pocket | Sonoma | 17,357 | October 9, 2017 | October 31, 2017 | | | |
| Nuns | Napa, Sonoma | 56,556 | October 8, 2017 | October 30, 2017 | 3 | Merged with the Norrbom, Adobe, Partrick, Pressley, and Oakmont Fires. 1,355 structures destroyed | |
| Lobo | Nevada | 821 | October 9, 2017 | October 18, 2017 | | At least 30 structures destroyed | |
| La Porte | Butte | 6,151 | October 9, 2017 | October 19, 2017 | | | |
| Cherokee | Butte | 8,417 | October 8, 2017 | October 16, 2017 | | | |
| Cascade | Yuba | 9,989 | October 9, 2017 | October 19, 2017 | 4 | 143 residential and 123 outbuildings destroyed | |
| Bear | Santa Cruz | 391 | October 16, 2017 | October 27, 2017 | | 4 structures destroyed, 7 injuries | |
| Atlas | Napa, Solano | 51,624 | October 8, 2017 | October 28, 2017 | 6 | 781 structures destroyed, 40 structures damaged | |
| 37 Fire | Sonoma | 1,660 | October 9, 2017 | October 12, 2017 | | 25 structures destroyed, 55 structures damaged | |

OCTOBER FIRES



ORANGE COUNTY, CANYON 2 FIRE, OCTOBER 9, 2017



DECEMBER 2017 CONDITIONS



SOUTHERN CALIFORNIA FIRES DECEMBER 2017

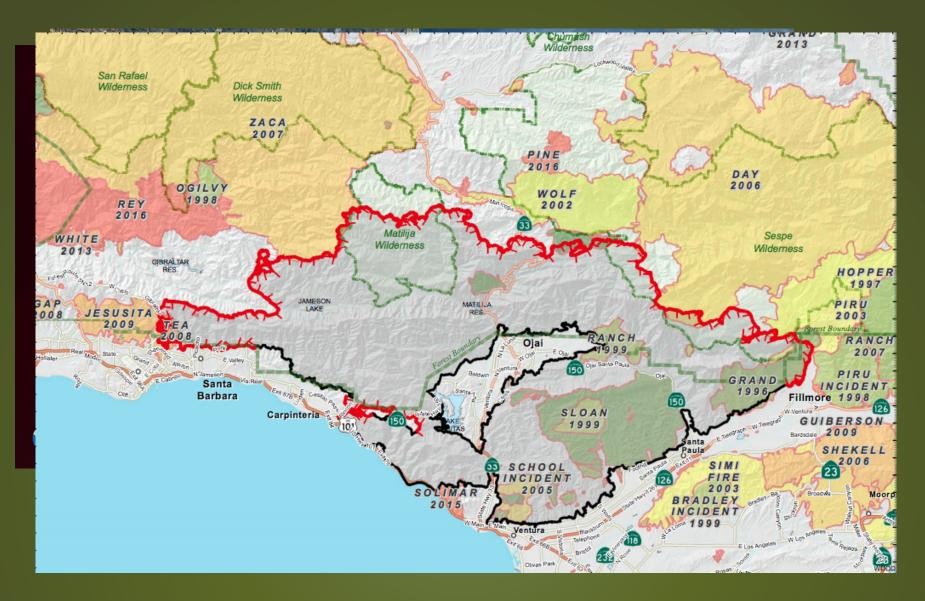
December 2017 Southern California wildfires



Satellite image of the smoke from the Thomas Fire and 2 smaller wildfires, on December 5, 2017.



THOMAS FIRE 2017



LARGER DECEMBER 2017 FIRES

| Thomas | Ventura | 281,893 | December 4, 2017 | January 12, 2018 | Contained | Largest wildfire in modern California history: 1,063 structures destroyed, 280 buildings damaged, 2 firefighters injured, 1 firefighter and 1 civilian killed |
|--------|----------------|---------|---------------------|----------------------|-----------|---|
| Creek | Los Angeles | 15,619 | December 5, 2017 | January 9, 2018 | Contained | 123 buildings destroyed, 81 buildings damaged, 3 firefighters injured |
| Rye | Los Angeles | 6,049 | December 5, 2017 | December 12, 2017 | Contained | 6 buildings destroyed, 3 structures damaged, 1 firefighter injured |

| Skirball | Los Angeles | 422 | December 6, 2017 | December 15, 2017 | Contained | Illegal cooking fire | 6 structures destroyed, 12 structures damaged, 3 firefighters injured |
|----------|----------------|-------|---------------------|----------------------|-----------|-------------------------|---|
| Lilac | San Diego | 4,100 | December 7, 2017 | December 16, 2017 | Contained | | 157 structures destroyed, 64 structures damaged,3 firefighters and 4 civilians injured |

2017 YEAR END

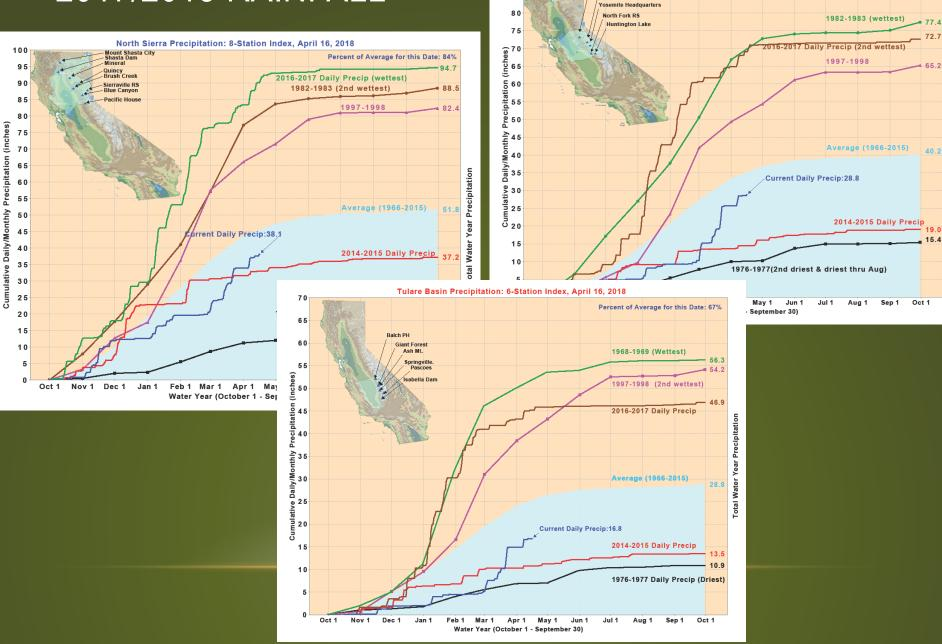
Top 20 Largest California Wildfires

| _ | | In side of Information | | | | | | | | | |
|-----------------|--------------------------------|--|----------------------------|----------------------------|--|--|--|--|--|--|--|
| 1 | 1 T | Incident Information | | | | | | | | | |
| 2 | 2 TI | | | | | | | | | | |
| 3 | 3 C1 | | | | | | | | | | |
| 4 | 4 V. | | | | | | | | | | |
| 5 | 5 W | | Last modifi | ed on Jan 24, 2018 | | | | | | | |
| 6 | 6 N | | | | | | | | | | |
| 7 | 7 TI | The below statistics are tracked on a weekly basis and provide a snapshot of | | | | | | | | | |
| 8 | | acres burned. These are preliminary numbers taken from our Computer Aide | | | | | | | | | |
| 9 | 9 JC | and will likely change as dispatched wildfires may end up being other types of fires or false alarms. | | | | | | | | | |
| 10 | 10 B | These numbers are subject to change until the final fire season reports are co | ompleted a | and tabulated. | | | | | | | |
| 11 | 11 A | | | | | | | | | | |
| 12 | 12 PA | NUMBER OF FIRES AND ACRES: | | | | | | | | | |
| 13 14 | 13 FV 14 SA | | | | | | | | | | |
| 14 | 15 C | Interval | Fires | Acres | | | | | | | |
| 16 17 | 16 H 17 R | January 1, 2017 through December 31, 2017 | 7,117 | 505,956 | | | | | | | |
| 18 | 18 Bl | January 1, 2016 through December 31, 2016 | 4,785 | 244,319 | | | | | | | |
| 19 20 | 19 L. 20 El | 5 year average (same interval) | 4,835 | 202,786 | | | | | | | |
| 20 | 20 2.1 | 2017 Combined YTD (CALFIRE & US Forest Service) | 9,133 | 1,248,606 | | | | | | | |
| ** Fii ***Ti | **"Stru ***This responsi | (Statistics include all wildfires responded to by CAL FIRE in both the State Re as the Local Responsibility Area under contract with the department. Statistic wildfires in State Responsibility Area protected by CAL FIRE's contract count provided in the annual Wildfire Activity Statistics Report (Redbook) once it's p | s may not ties. Final i | include numbers will be | | | | | | | |

2018 SUMMER OUTLOOK

- Rainfall slightly below average
- Wet March
- Snowpack, first part of year low amounts follow by a late march snowpack and then warm rains and warm temperatures
- Healthy grass crop
- Large dead fuel loading from drought years

2017/2018 RAINFALL



90

85


Calaveras Big Trees

Hetch Hetchy

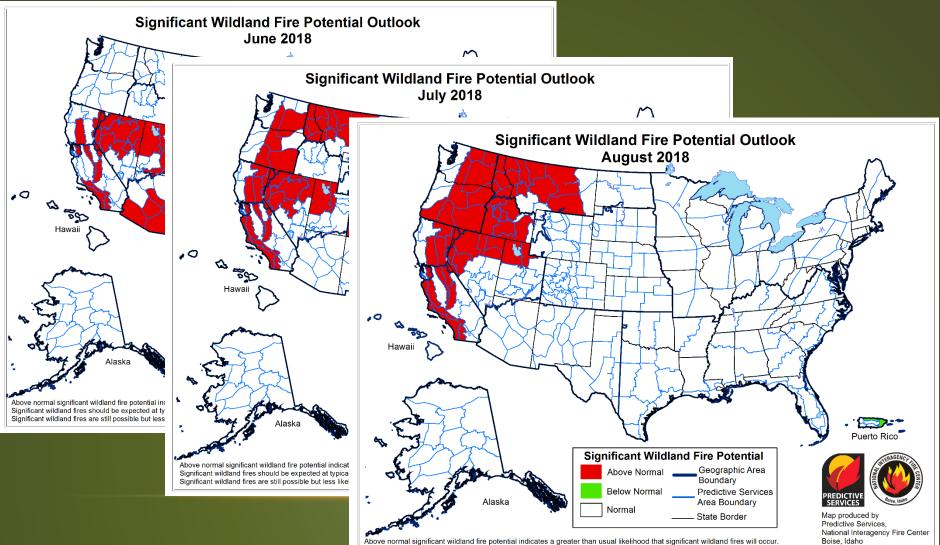
San Joaquin Precipitation: 5-Station Index, April 16, 2018

Percent of Average for this Date: 82%

HEAVY FUEL LOADING



2018 SEASONAL OUTLOOK



Significant wildland fires should be expected at typical times and intervals during normal significant wildland fire potential conditions. Significant wildland fires are still possible but less likely than usual during forecasted below normal periods

Boise, Idaho Issued May 1, 2018 Next issuance June 1, 2018

QUESTIONS?

