



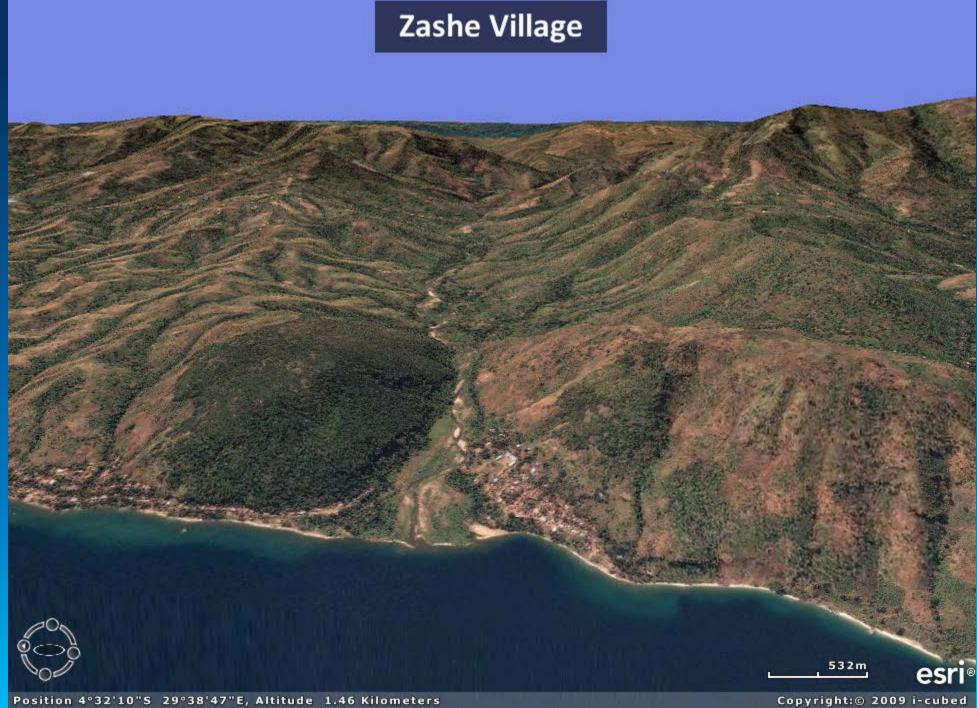
🥏 🔭 🦄 the Jane Goodall Institute

TACARE Project


Zashe Village Participatory Map Mkuyuni Sokoni Mibombo Kitongoji Nijia Burende-Nyarubanda Mto-Kagema Zashe Msitu-Kibwe Njia Kagunga-Kiziba **Kiziba** 794500 796500 Village Boundary Marker RELIGION **TACARE** Church Village Forest Reserve Mosque Produced: Lilian Pintea. Data Collection: Silvanus S. Bagambi; Julius M. Ishabakaki; Aristides A. Kashula; Aman C. Kingu; Sania M. Lumelezi; Moshi Alli Sanze. 500 Meters 125 250

Common language



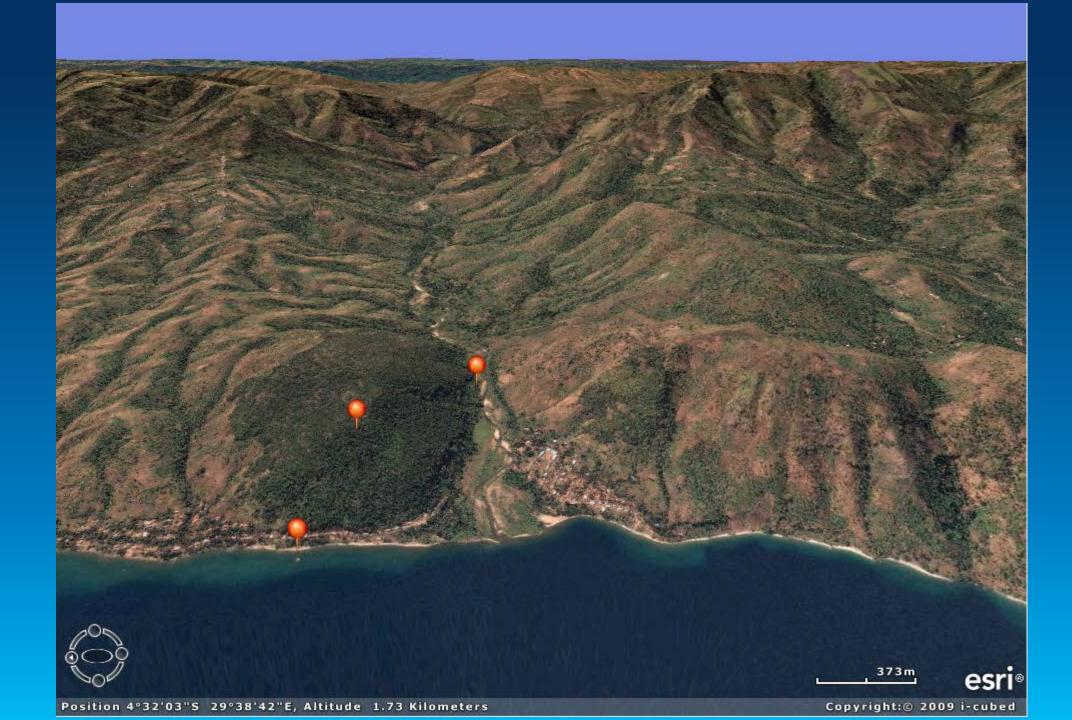


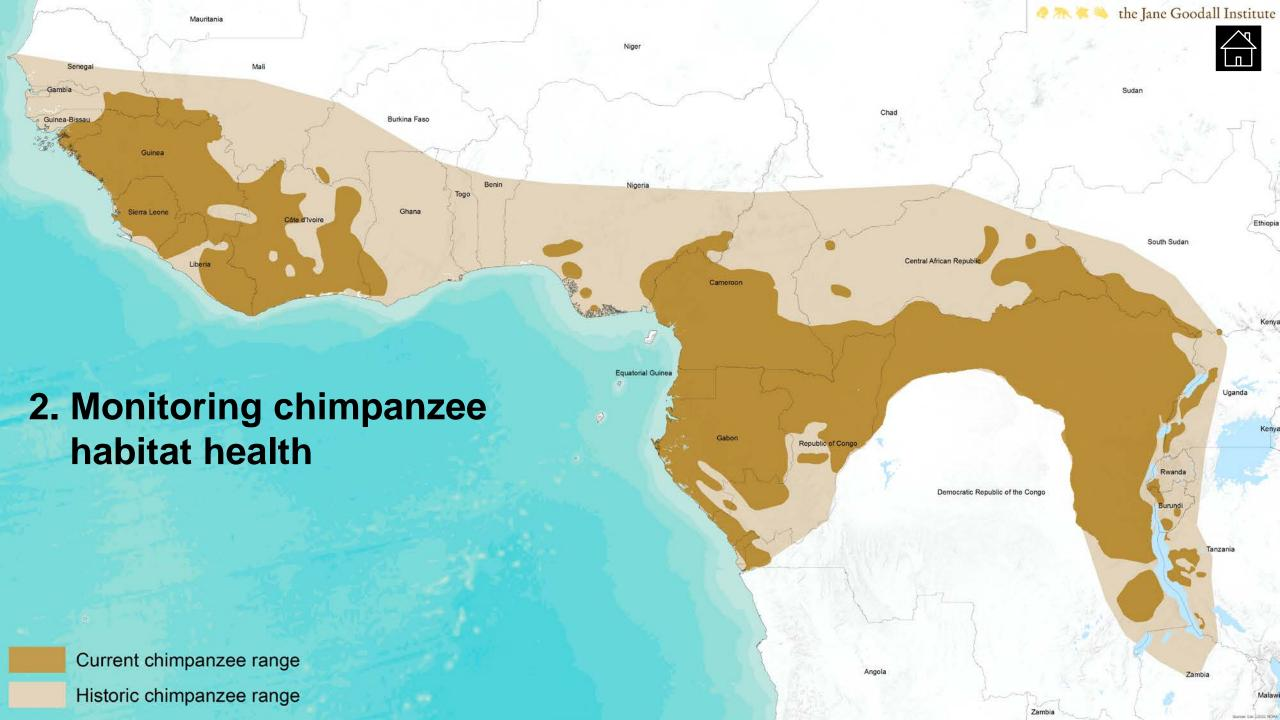


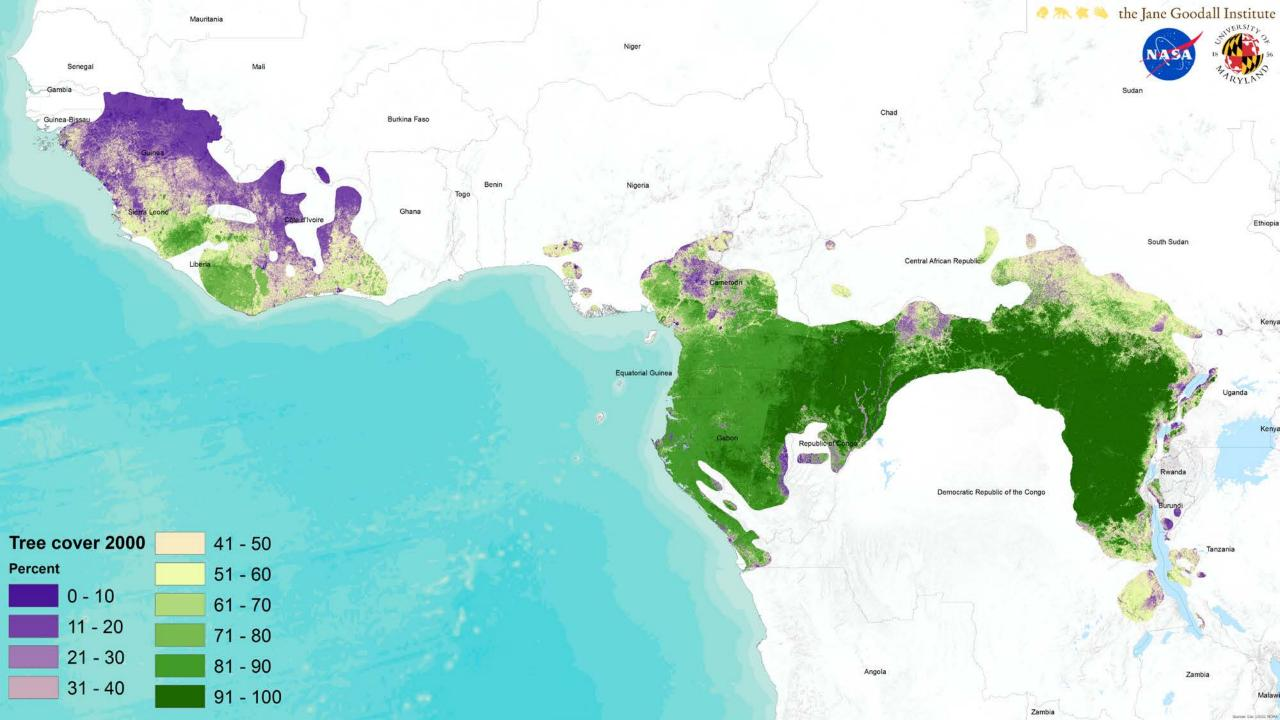


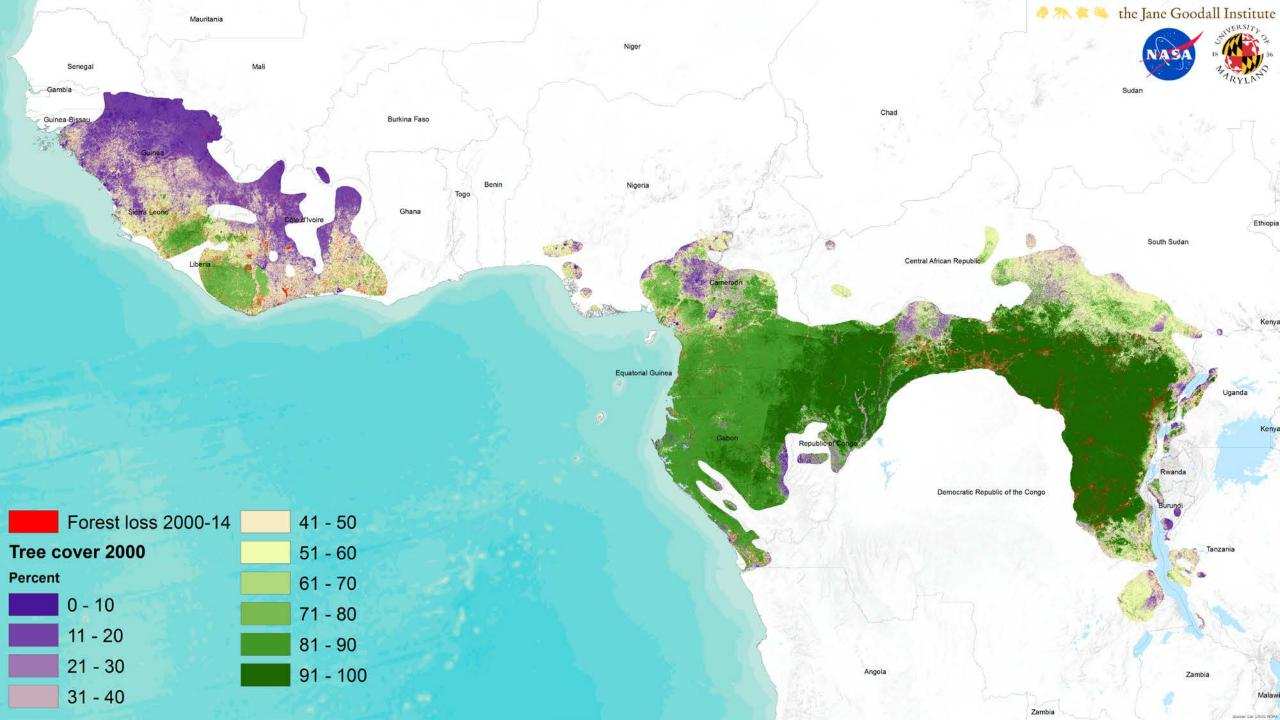
Position 4°32'03"S 29°38'42"E, Altitude 1.73 Kilometers

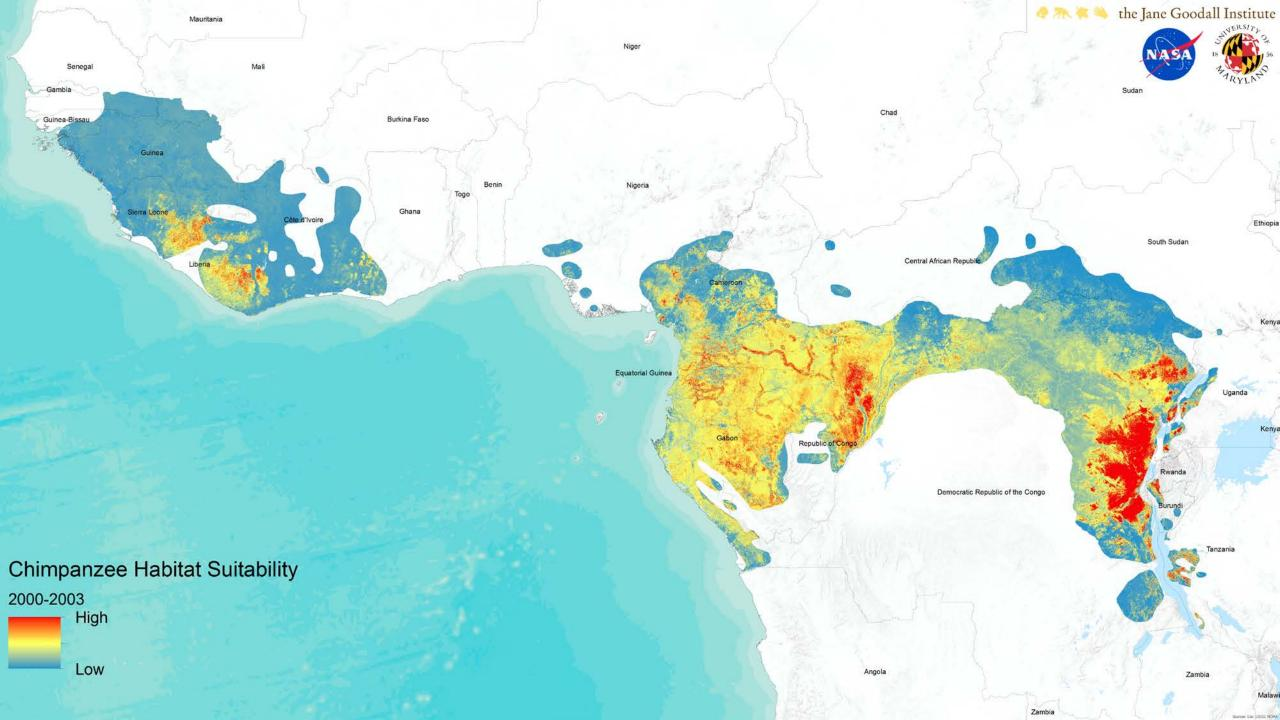
Copyright: © 2009 i-cubed

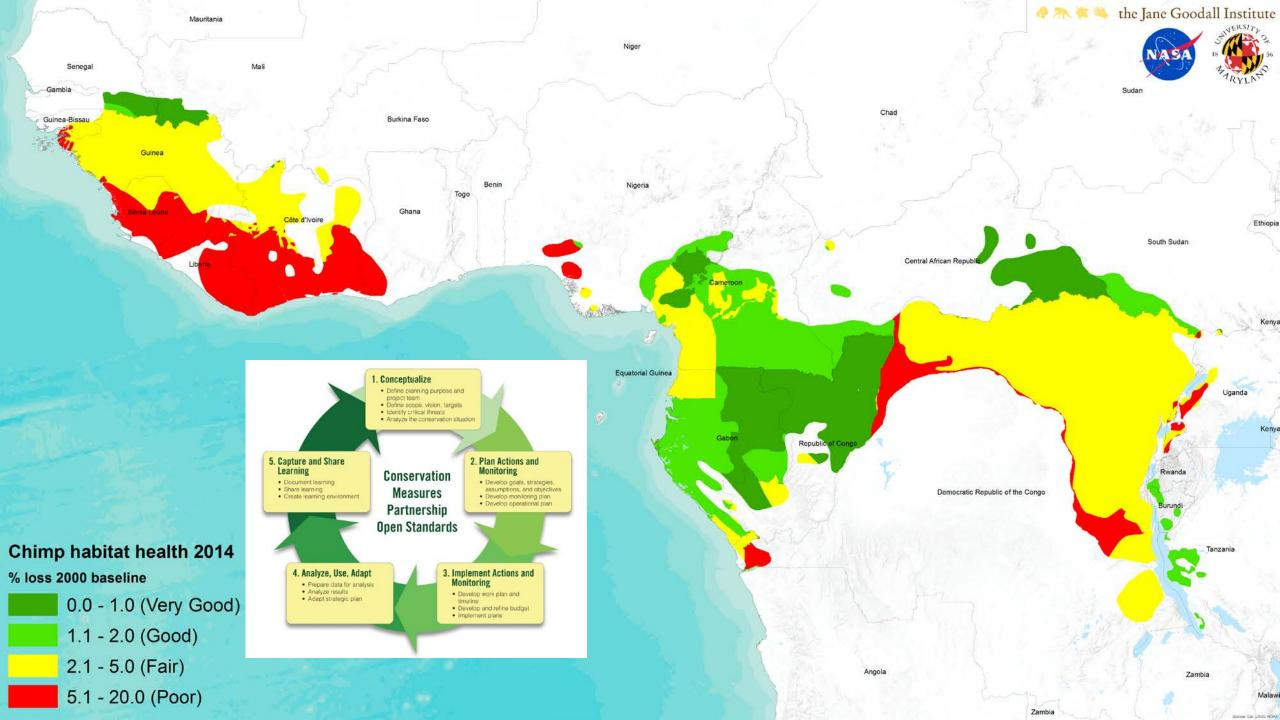




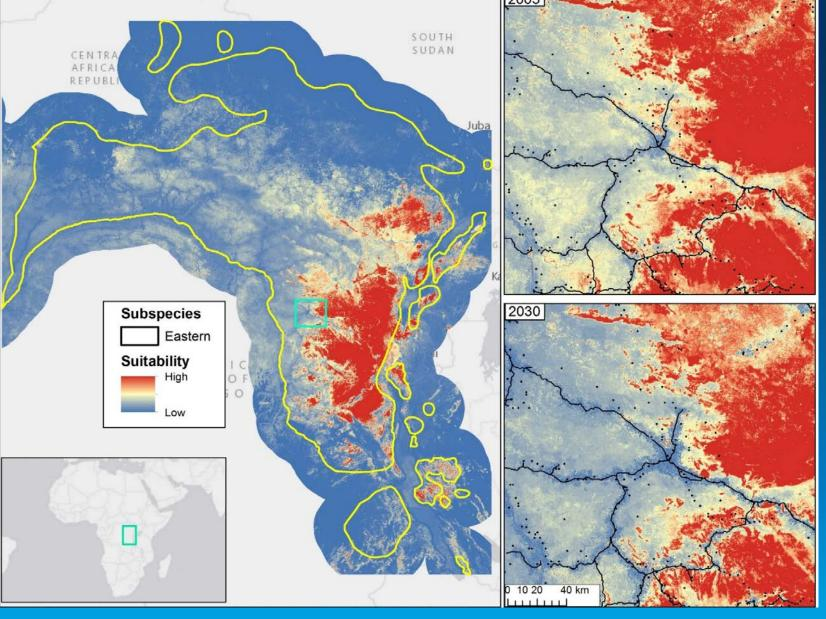








3. Monitoring threats to chimpanzee habitats

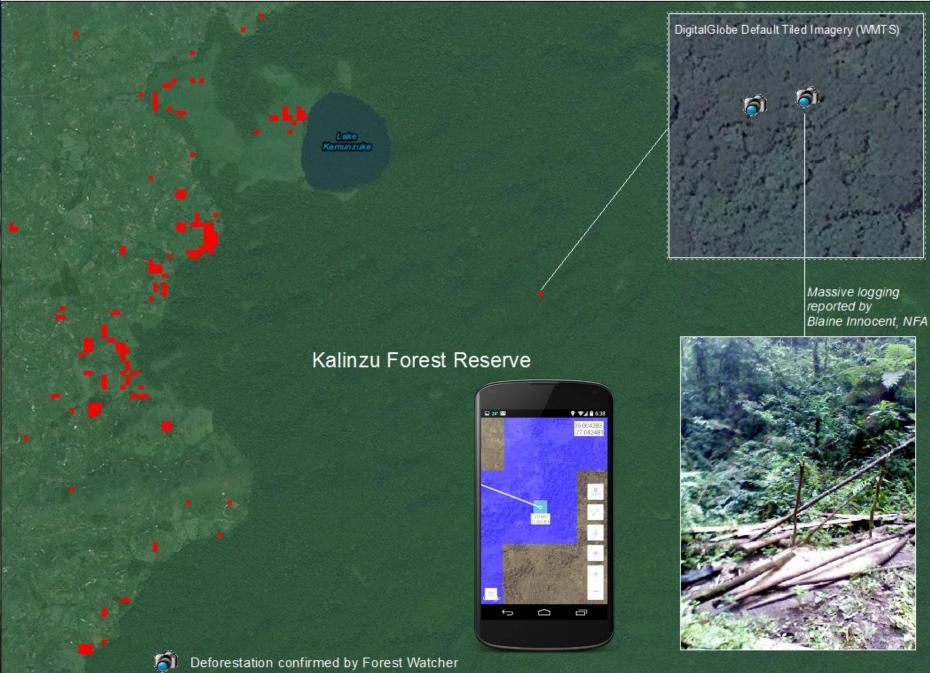


Eastern chimpanzee habitat suitability for 2005 and forecasted to 2030. Roads and human settlements are shown in the zoomed inset maps.

GLOBAL FOREST WATCH

4. Law enforcement

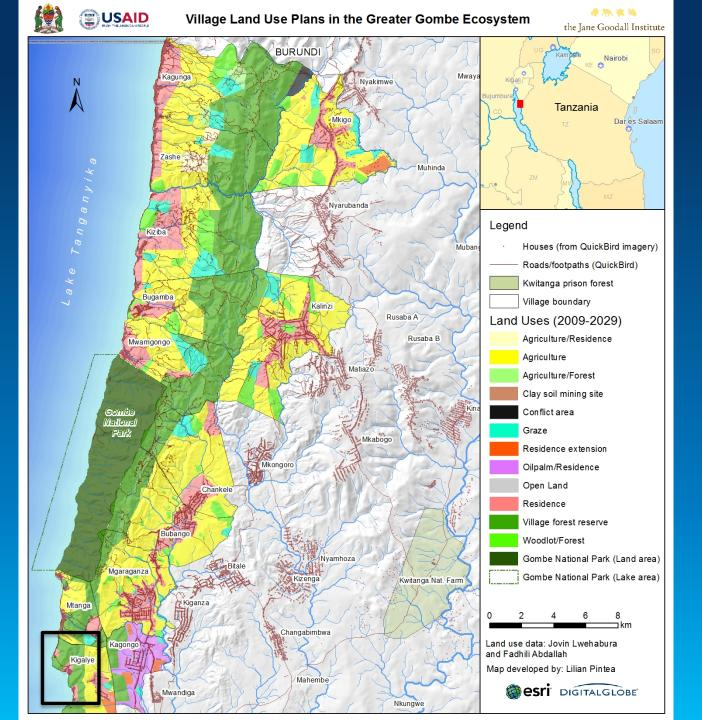




UMD Forest loss

Soures: Earl, Digital©lobs, ©aoEya, Eartinstar ©aographica, CNES/Airbus DS, USDA, USOS, AEX., ©atmapping, Aarogild, 10N, 107, sevissiopo, and the OlS Usar Community, Earl, HERE, DaLorma, TomTom, Mapmyindia, & OpanStractiviap contributors, and the OlS Usar community


5. Measuring conservation success



5. Measuring conservation success

2005 - 2014 Digital Globe Imagery of Kigalye Village Forest Reserve






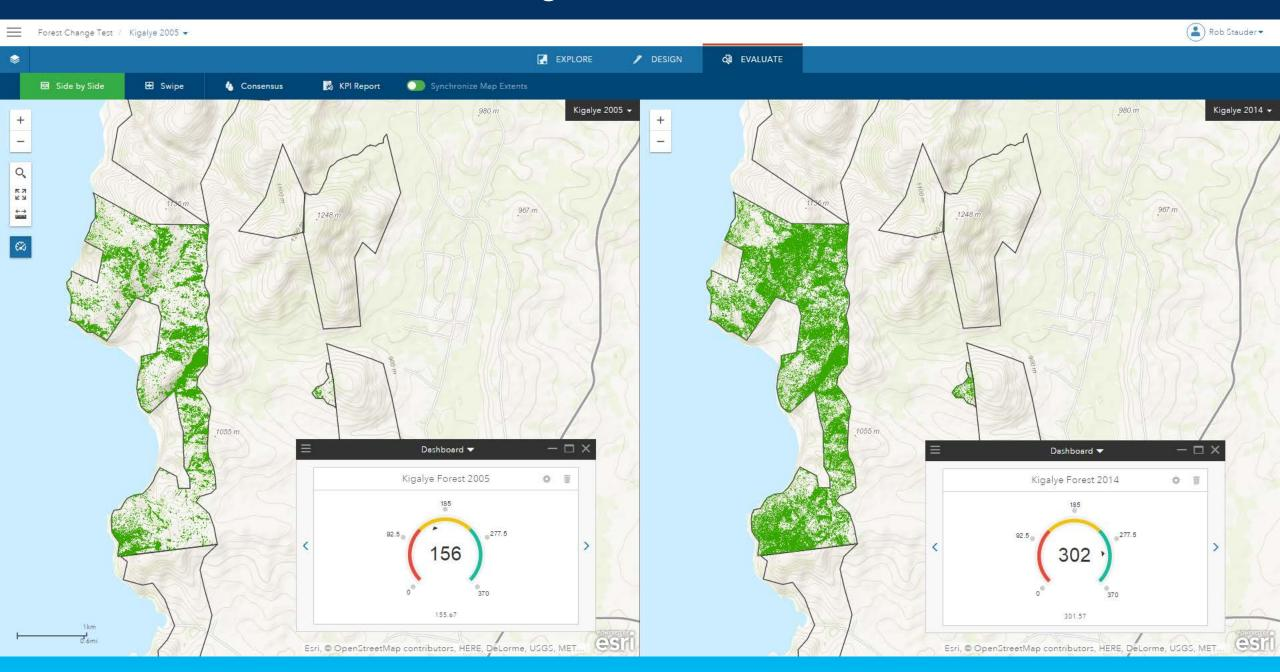
1. Measuring conservation success

2005 - 2014 Digital Globe Imagery of Kigalye Village Forest Reserve



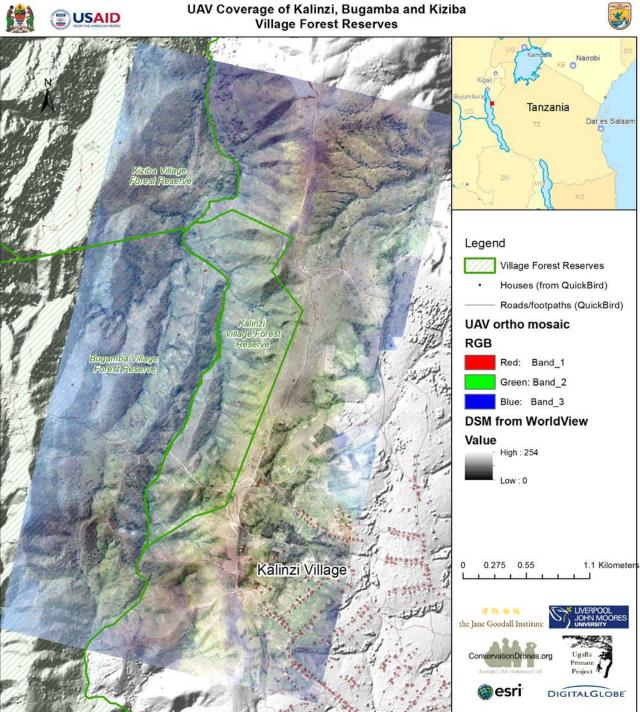


1. Measuring conservation success



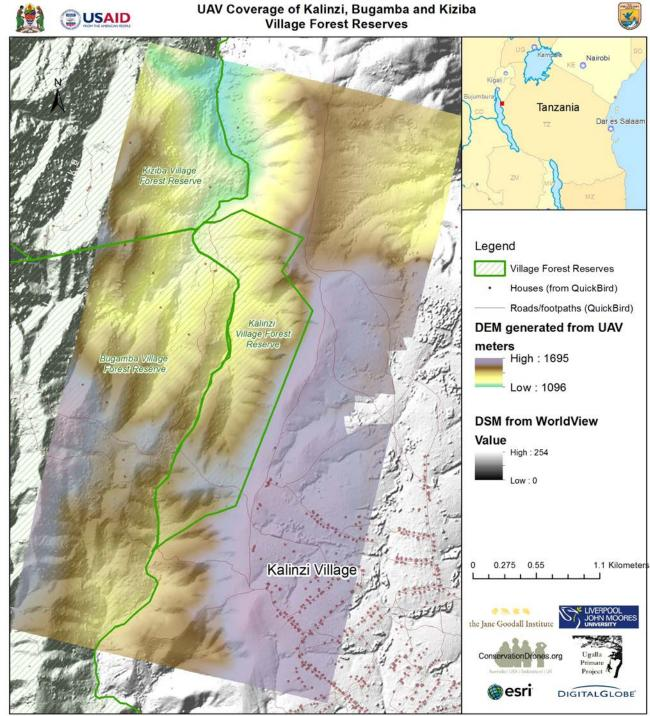


Source: Conservation Drones, Ugalla Primate Project the Jane Goodall Institute





Source: Conservation Drones, Ugalla Primate Project the Jane Goodall Institute









New illegal farms in Bugamba Village Forest Reserve near Kalinzi village as detected by 2015 and 2016 UAV/drone images

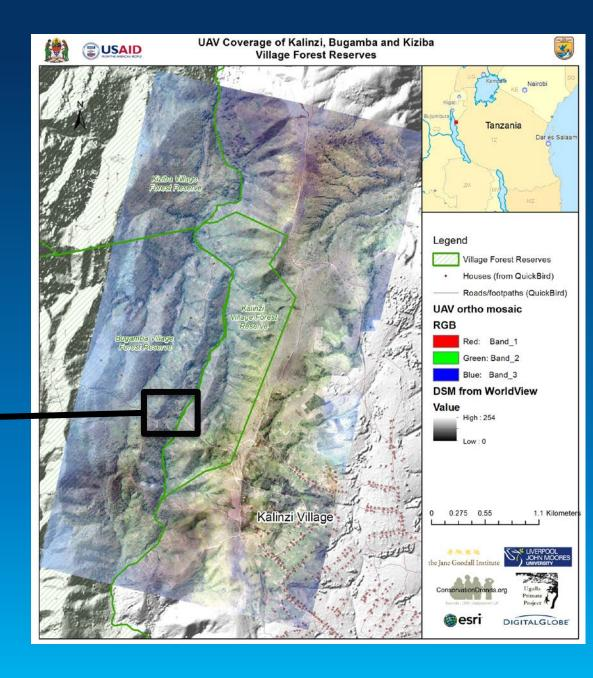






























Local communities and Governments of Tanzania, DRC, Uganda and Republic of Congo

THANK YOU!

















